<u>The Pinery Planned</u> <u>Development Guide 3rd</u> <u>Amendment</u>

Compilation of text from Amendments 3, 13, 16, 19, 20, 21, 25, & 28 Map updated through 28th amendment

As of September 2021

Pre-Preamble

This document represents a compilation of all amendments for The Pinery Planned Development Guide specific to the <u>area portioned off by the 3rd Amendment</u>. (See map in Exhibit B for 3rd Amendment area). It has been placed in this format for clarity, ease of navigation and understanding.

<u>There are three different versions of The Pinery Planned Development Guide</u>. Each version pertains to a different land area of The Pinery PD. This Guide (3rd Amendment) is controlling for the land area in the southern portion of the Pinery known as High Prairie Farms and the northwest portion of The Pinery west of Hwy 83. When the 3rd Amendment was passed, it was controlling for all undeveloped land in The Pinery PD. However, it was superseded by the 5th Amendment for the areas in the southern most portions on both the east and west sides of Hwy 83, and the 11th Amendment (2001) subsequently superseded part of the 5th Amendment (the land area west of Cherry Creek in the southwestern portion).

The map in Exhibit B is the most updated version of the map and is different than the map included in the original document. The 24th Amendment map is the most updated map for the area east of Hwy 83, and the 28th Amendment map is the most updated map for the area west of Hwy 83.

An official version of the Development Guide, updated through the 28th Amendment, is also in a PDF form. The text in this document is only a summary and may contain inaccurate information. It should not be relied upon and should be reviewed in conjunction with the PDF.

Table of Contents

| Article | e I: Motion |
|---------|-----------------------------------------------------|
| Article | e II: Preamble and Mitigation |
| Α. | Preamble6 |
| В. | Mitigation7 |
| C. | County Certification |
| Article | e III: General Provisions19 |
| Α. | Application19 |
| В. | Authority19 |
| C. | Adoption |
| D. | Relationship to County Regulations20 |
| E. | Enforcement |
| Article | PIV: Control Provisions |
| Α. | Transfer of Density |
| В. | Density Reserve |
| C. | Planning Area Boundaries |
| D. | Road Alignments |
| E. | Borrow Sites |
| Article | e V: Definitions |
| A. \ | Vord Usage |
| B. C | Definitions |
| Article | e VI: Land Use Regulations |
| Α. | Residential Planning Areas - General |
| В. | Equestrian Estate Residential Planning Area |
| C. | Estate Planning Area |
| D. | Single Family Planning Area |
| E. | Multi-Family Planning Area |
| F. | Additional Restrictions for Residential Development |
| G. | Recreation Facilities Planning Area |
| Н. | Convenience Commercial Planning Area41 |
| I. | Commercial Planning Area |

| J. | Business Park Planning Area4 | 5 |
|---------|-----------------------------------------------------------------------------|---|
| К. | Community Service Planning Area4 | 9 |
| L. | Parks and Open Space Planning Zone5 | 1 |
| M. | Entryway Open Space Planning Area5 | 4 |
| N. | Town Center Area5 | 5 |
| 0. | Uplands Commercial Planning Zone – removed with 28 th Amendment5 | 6 |
| Ρ. | Design Guidelines | 7 |
| Article | VII: Ancillary Use Standards8 | 7 |
| Α. | Lighting | 7 |
| В. | Signs8 | 7 |
| C. | Fences and Retaining Walls9 | 0 |
| D. | Screening9 | 1 |
| E. | Accessory or Primary Exterior Storage9 | 1 |
| F. | Common Open Space/Landscaping9 | 1 |
| Exhibit | A9 | 3 |
| Exhibit | B9 | 4 |
| Exhibit | : C9 | 6 |

Article I: Motion

mil in 5 1. 9007911 - 04/03/90 16:00 - RETA A. CRAIN DOUGLAS CO. COLO. CLERK & RECORDER 80905 - P0039 - \$810.00 - 4/ 162 ARTICLE I - MOTION MINUTES OF THE DOUGLAS COUNTY BOARD OF COMMISSIONERS State of Colorado, County of Douglas. At a regular meeting of the Board of County Commissioners for Douglas County, Colorado held at 961 S. Plum Creek Boulevard in Castle Rock on Tuesday, the 8th day of August, A.D. 1989, there were: At a regular Susan McDanal, Chairman Present Susan McDanal, Chalrman Chris Christensen, Commissioner James R. Sullivan, Commissioner Michael Maag, County Manager Lisa Wenger, Assistant County Attorney Jan Krause, Secretary Present Present Present Present Present when the following proceedings, among others, were had and done, to-wit: PINERY/HIGH PRAIRIE FARMS -- 3RD MAJOR PLAN AMENDMENT -- APPROVED Donald Moore of the Planning Department presented the bonald Moore of the Planning Department presented the request for the 3rd major plan amendment, rezoning and final plat. Bob Felsburg, representing the Misty Pines Environmental Control Committee, stated a concern of the committee is the road-way designs that would affect the visual impacts and also the increase in traffic on Ponderosa Drive if it is made an arterial. Robert Beebe, legal counsel representing Southeast Suburban Water and Sanitation District commented that a dispute of the District Robert Reebe, legal counsel representing Southeast Suburban Water and Sanitation District, commented that a dispute of the District is whether wastewater from the area will be handled by septic systems or by the district central wastewater treatment system. Rick Kinschelle of the Tri-County Health Department explained that the development as proposed would be suitable for on-site septic systems, and septics would not pose a problem to the drinking water in the area. Discussion followed regarding total costs of septic as compared to sewer. Several residents asked for clarity in the wording on the signs at the entrance to The Pinery, what streets will be renamed, and what the speed limits will be throughout the subdivision upon completion of the project. Dave McMann of Senior Corp. announced that Senior Corp. will bear the costs of the monitoring wells and the formation of the management agency. This is Planning Department Number the management agency. ZR89-8, ZR89-10. MOTION MADE BY COMMISSIONER MCDANAL: I move approval of the rezoning and 3rd Major Amendment ZR89-8, ZR89-10, for High Prairie Farms at The Pinery to include the following: 1) Rezoning of the Syzmanski Subdivision, Lots 2 and 3 from Agri-cultural to PD. Waiver of Section 14 of the Douglas County Page 1 of 3

9007911 - 04/03/90 16:00 - RETA A. CRAIN DOUGLAS CO. COLO. CLERK & RECORDER 80905 - P0040 - \$\$10.00 - 5/ 162

5

in

Zoning Resolution relative to acceptance of the proposed sign code in place of the Douglas County sign code submitted by the applicant; 6) roadway standards addendum as proposed by the applicant; 7) variance to certain elements within Chapter 15 of the Douglas County Storm Water Drainage Criteria Manual depicted in Exhibit A. Approval of the major amendment to be conditional as follows: 1) that the floating/undesignated dwelling units of 194 be reduced to 130; the setback to the barn structure within the Equestrian Center be increased from 100 feet to 300 feet; the Denver Southeast Water and Sanitation District shall be appointed the management agency to include the function of monitoring. Subsection A. - The applicant agrees to provide the cost of monitoring wells and initial costs incurred in the establishment of said management agency. Subsection B. - The management agency shall be established within four months from the date of approval of this amendment. No further plat for Filing A shall be processed until this commitment is fulfilled. The applicant agrees that at a later date should the provision of central sewer be deemed economically viable, any further lots to be platted will be connected to a central sewer system, and finally, the developer and the County agree that any off-site litigation/impact fee and service cost recovery regulations guidelines or other authority of general applicability adopted or promulgated by the County shall apply to High Prairie Farms at The Pinery with such regulations/guidelines or other authority are of general applicability to the development of land in Douglas County.

All Commissioners voted "aye."

The Motion carried. This is Motion Number M-989-375.

PINERY/HIGH PRAIRIE FARMS, FILING #1 - PRELIMINARY PLAN/FINAL PLAT - APPROVED

Don Moore of the Planning Department presented the request of Senior Corp. for preliminary plan and final plat approval for Filing # 1 to develop 179 single-family residences on 517 acres, approximately 2.5 acre lots. This is Planning Department SB89-8. The final plat is to plat 68 of the total 179 lots in the preliminary plan. The Planning Commission approved with no conditions. This is Planning Department Number SB89-15.

MOTION MADE BY COMMISSIONER CHRISTENSEN: I move approval of the Preliminary Filing Plan # 1, project file SB89-8 for High Prairie Farms.

All Commissioners voted "aye."

The Motion carried. This is Motion Number M-989-376.

Page 2 of 3

9007911 - 04/03/90 16:00 - RETA A. CRAIN DOUGLAS CO. COLO. CLERK & RECORDER B0905 - P0041 - \$810.00 - 6/ 162

MOTION MADE BY COMMISSIONER CHRISTENSEN: I move approval of Final Plat project file SB89-15 which plats 68 single family lots and the 179 lots approved in SB89-8.

All Commissioners voted "aye."

The Motion carried. This is Motion Number M-989-377.

ADJOURNMENT

2

and the set

There being no further business to come before the Board, the Chairman adjourned the meeting at 9:30 p.m. until August 15, 1989.

Page 3 of 3

Article II: Preamble and Mitigation

A. Preamble

The Pinery PD Master Plan and Development Guide provides a comprehensive controlling document for the regulation of land within The Pinery PD Master Plan area, a planned community in the unincorporated area of Douglas County, State of Colorado. Douglas County approved the zoning for Pinery PD Master Plan on July 26, 1972. At the time the zoning for The Pinery Planned Development was approved, there were no legal requirements for the developer to submit a Development Guide to Douglas County.

On May 11, 1984, Senior Corp. ("Senior") requested a minor adjustment to the eastern portion of The Pinery PD Master Plan; this adjustment was approved as a minor adjustment by the Douglas County Planning Director. At the request of the Douglas County Planning staff, a Development Guide for The Pinery PD Master Plan, Adjustment (May 31, 1984) area was completed and recorded in 1985 (hereinafter 1985 Development Guide). Senior requested a Major Plan Amendment on December 19, 1986, for the entire Pinery PD Master Plan and a rezoning to include an additional four hundred and eighty (480) acres and forty and 2/10 (40.2) acres (Filing 10) in The Pinery PD Master Plan. The Development Guide has been extended to all property within The Pinery PD Master Plan area, as amended by the Major Plan Amendment/Rezoning (April 7, 1987) (hereinafter "Pinery PD Plan"), and modifications to the Development Guide were suggested. On February 15, 1989, Senior submitted a Major Plan Amendment for the selected portions of The Pinery east of State Highway 83 and south of the old Pinery, approximately one thousand six hundred ninety five (1,695) acres. The 1989 plan amendment decreased the density on the east side from two thousand seven hundred thirty-six (2,736) units to nine hundred forty-one (941) units. For approximately one thousand one hundred (1,100) acres of the southeast portion of The Pinery, the density was reduced from two thousand two hundred forty-nine (2,249) units to four hundred fourteen (414) units, resulting in primarily two and one-half (2.5) acre lots. This low-density area is known as High Prairie Farms. Senior had one hundred and ninety-four (194) in a density reserve pool for this southeast area. These reserve units could be allocated to any Planning Area(s) on the east side by a Minor Plan Amendment. Concomitant with the reduced densities in the 1989 Plan Amendment, modifications were made in the infrastructure, such as parks, open space, roads and schools. This Development Guide, approved August 8, 1989, is controlling for all property in the Pinery PD Plan and, as the comprehensive Development Guide, supersedes the 1985 and 1987 Development Guides.

This Development Guide sets forth land uses and development standards for the continued development of The Pinery PD Plan area. The Development Guide also establishes variations in standards and requirements for development which are divergent from the standards and services outlined in the Douglas County Zoning Resolutions and substantive resolutions.

While preparing the 1984 Master Plan Adjustment, the 1987 Major Plan Amendment/Rezoning to The Pinery PD Master Plan and revisions to the Development Guide, Senior had numerous meetings and consultations with adjacent property owners, representatives of adjacent Homeowners Associations, the Douglas County School District, the Douglas County Parks and Open Space Department, the Douglas County Engineering Staff, the Douglas County Planning Staff and Douglas County officials. The PD Master Plan and this Guide have been modified

several times to incorporate and address specific issues and concerns raised at those meetings. In order to facilitate this planned development, Senior has provided certain agreements and commitments which shall be, after the approval of this Development Guide and PD Plan, binding upon Senior, its successors and assigns, with respect to the land within The Pinery PD Plan which it owns, as set forth in the Development Guide. Such assurances and commitments are as follows:

B. Mitigation

Douglas County approved zoning for The Pinery Planned Development, pursuant to a request to Terracor, on July 26, 1972. Terracor filed for bankruptcy and pursuant to the bankruptcy plan (Order of November 29, 1982 Confirming the Second Amended Consolidated Chapter 11 Plan of the Debtor (Terracor) of November 4, 1982), and the Douglas County Agreement (October 4, 1982), funds aggregating \$657,000.00 were provided to Douglas County to complete roadway and drainage improvements.

During the review of the 1984 Pinery PD Master Plan Adjustment, concerns were raised about impacts of The Pinery development on regional and local infrastructure and facilities. Senior committed to requested mitigations in the 1985 Development Guide. In December of 1986, Senior requested a Major Plan Amendment to transfer density from portions of The Pinery east of State Highway 83 to portions of The Pinery west of State Highway 83. This reduced the overall density on the Pinery east of State Highway 83 from three and 14/100 (3.14) to one and 65/100 (1.65) dwelling units per acre. Senior requested that an additional four hundred eighty (480) acres west of State Highway 83 and forty and 2/10 (40.2) acres east of State Highway 83 be included in the planned development, but with no additional units added to the total units approved in 1972. With the transfer of density and rezoning, the overall density of the Pinery west of State highway 83 is one and 58/100 (1.58) dwelling units per acre. Local residents, the Douglas County School District, the Douglas County Parks and Open Space Department, the Douglas County Engineer, the Douglas County Planning Staff and Douglas County Commissioners raised concerns about the impacts of The Pinery development on the regional and local infrastructure, services and facilities. In response to their concerns about major roadways, such as Jordan Road Extended, North Pinery Parkway Extended, Parker Frontage Road, State Highway 83, North and South Pinery Parkway and Villages of Castle Rock Road; schools; local and regional parks; and mass transportation, etc., Senior, its successors and assigns, committed to provide mitigations, which were recognized to mitigate impacts associated with The Pinery PD Plan area.

- <u>Cash Contribution</u> Completed 11/85 Immediately following approval and recordation of The Pinery Development Guide in 1985, Senior contributed and Douglas County accepted a cash payment of \$500,000.00.
- <u>S. Pinery Parkway (East Side)</u> Completed 11/85
 Immediately following approval and recordation of the 1985 Pinery Development Guide, Senior resurfaced the South Pinery Parkway from State Highway 83 east to the intersection of South Pinery Parkway and Hyperion Way (The Pinery Filing 8A), approximately two-thirds (2/3) of a mile.
- 3. <u>N. Pinery Parkway (East Side)</u> Completed 11/85

Concurrent with improvements to South Pinery Parkway, Senior improved North Pinery Parkway from east of the intersection of State Highway 83 and North Pinery Parkway to the intersection of North Pinery Parkway and Lakeview Drive in 1985.

- 4. <u>State Highway 83 Right-of-Way</u> Following approval and recordation of the 1987 Pinery PD Plan and Development Guide, Senior shall, upon request of the Douglas County Commissioners, convey by Special Warranty Deed with a title commitment warranting title to Douglas County, an additional right-of-way not to exceed one hundred fifty (150) feet total width, for State Highway 83 which is owned by Senior. For State Highway 83 which is owned by Senior. For State Highway 83 which is owned by Senior. If not requested by Douglas County prior to the platting of affected parcels, Senior will dedicate, as appropriate, portions of the right-of-way for State Highway 83 with final plats. Donations by Senior directly to the Colorado Department of Highways will satisfy Senior's obligations pursuant to this section, (See: County Commissioners letter of August 17, 1988 recorded on August 25, 1988 at Book 810, Page 187 attached hereto as Exhibit A.)
- 5. <u>State Highway 83 Intersections</u> That State Highway 83 intersection improvements for North and South Pinery Parkways, Bayou Gulch Road (west side of State Highway 83), should they be required by the State Highway Department, will be paid for by Senior, as may be required by the Board of County Commissioners at the time of platting. Douglas County recognizes that Senior in 1988/1989 completed the following: improvements, including signalization, to the intersections of State Highway 83 and North Pinery Parkway, High Prairie Drive (South Pinery Parkway), and Bayou Gulch at Ponderosa High School and dedication of land adjacent to State Highway 83 for highway slope easements. Additional intersection improvements may be necessary, especially to accommodate development of The Pinery properties west of State Highway 83.
- 6. <u>State Highway 83 Commercial Intersections</u> That intersection improvements on State Highway 83 necessary for access to The Pinery commercial parcels adjacent to State Highway 83 will be determined by the State Highway Department, and funding of these highway intersection improvements shall be a condition at final plat approval for The Pinery commercial parcels adjacent to State Highway 83.
- 7. Jordan Road Right-of-Way Following approval and recordation of the 1987 Pinery PD Plan and Development Guide, PJV shall, upon request of the Douglas County Commissioners, convey by Special Warranty Deed with a title commitment warranting title to Douglas County, that property owned by PJV which is necessary for a right-of-way, not to exceed one hundred fifty (150) feet total, for the proposed Jordan Road extension, as extended from Bayou Gulch Road through PJV property and as illustrated on The Pinery PD Plan. If not requested by Douglas County prior to the platting of affected parcels, PJV will dedicate, as appropriate, portions of the right-of-way for Jordan Road with final plats.
- Jordan Road Construction/Design Prior to and/or concurrent with the development of the southern portions of The Pinery Pi Plan west of State Highway 83, Senior commits to participate in the design, funding and construction of that portion of Jordan Road within the PD Plan. Senior further commits to construct the Jordan Road/Cherry Creek bridge minimum of four (4) lanes at levels required to serve the traffic generated by The Pinery

PD Plan area, and the bridge improvements can be phased with the development of the southern PD. Planning areas west of State Highway 83.

- 9. North Pinery Parkway (West Side) Following approval and recordation of the 1987 Pinery PD Plan and Development Guide, Senior shall, upon request of the Douglas County Commissioners, convey to Douglas County a right-of-way, not to exceed one hundred fifty (150) feet total width, by Special Warranty Deed with a title commitment warranting title to Douglas County, across the lands owned by Senior for the extension of the North Pinery Parkway beginning from State Highway 83 to Senior's westernmost boundary, as illustrated on The Pinery PD Plan. If not requested by Douglas County prior to platting of affected parcels, Senior will dedicate, as appropriate, portions of the right-of way for the North Pinery Parkway extension with the final plats. Senior will be responsible for the construction of local road improvements in the northern Commercial/Business Park Planning Areas, at the levels of improvements required to serve these Planning Areas. However, construction of North Pinery Parkway as a major arterial and a bridge over Cherry Creek shall not be the responsibility of Senior.
- 10. <u>Villages of Castle Rock Road</u> Following approval and recordation of the 1987 Pinery PD Plan and Development Guide, Senior shall, upon request of the Douglas County Commissioners, convey to Douglas County by Special Warranty Deed with a title commitment warranting title to Douglas County, a right-of-way not to exceed one hundred fifty (150) feet total width, across the lands owned by Senior for the extension of the Villages of Castle Rock Road into The Pinery, as illustrated on The Pinery PD Plan. If not requested by Douglas County prior to platting of affected parcels, Senior will dedicate, as appropriate, portions of the right-of-way for Villages of Castle Rock Road with final plats.
- 11. <u>Access Points</u> All access points, road locations and Planning Area boundaries on the PD Plan are conceptual in nature and may be altered, with County approval, as Minor Plan Amendments at the time of platting, site plan approval, development plan amendment and/or roadway design approval.
- 12. <u>Access to the Szymanski Subdivision</u> Lot 1 of the Szymanski Subdivision does have adequate access. However, if Lot 1 of the Szymanski Subdivision is developed for compatible, low density residences (two and one-half (2.5) acres or larger lots), Senior will consider providing access through High Prairie Farms. If such access is provided, road maintenance costs will be shared.
- 13. <u>Phasing</u> West Side Senior agrees to submit to Douglas County a phasing plan for the unplatted PD Plan area west of Cherry Creek, with -the first residential plat submitted for the property west of Cherry Creek. Such phasing plan shall be supported by a traffic study which addresses the impact of the continued development of the PD Plan area west of Cherry Creek on the area roads. The acceptance of the phasing plan by the Douglas County Commissioners will be based on adequate regional roadway infrastructure.
- 14. <u>Plat Fees</u> That each subdivision developer, upon approval and recordation of their respective final subdivision plats within The Pinery PD Plan Area, shall pay \$200.00 per platted dwelling unit to Douglas County, an estimated total payment of \$889,200.00, to be

used at the discretion of Douglas County to mitigate for local and regional impacts of The Pinery PD Plan.

- 15. <u>Timing of Dedication</u> Rights-of-way for arterial streets, as generally noted on the Plan, shall be reserved for-dedication to Douglas County. Final location and dedication of these properties to Douglas County shall occur upon request of the county or at final plat of these properties, whichever occurs first, and at no acquisition cost to the County, provided however that such conveyance shall not trigger, in and of itself, any construction of improvements by the developer. Senior shall provide Douglas County with easements in parks and open space areas, not dedicated to the County, necessary for maintenance of drainage facilities. Senior shall provide Douglas County with easements for public use of the regional trails, and Douglas County agrees to use monies including, but not limited to, impact fees from The Pinery PD Plan Development, to finance, construct and maintain regional trails within this PD Plan.
- 16. <u>Park-n-Ride</u> Senior will provide, at the request of the County and the Regional Transportation District, a four (4) acre site at a mutually agreeable location, for a mass transit Park-n-Ride.
- 17. <u>Regional Trails Plan</u> Senior has included a Master Regional Trails PD on the 1989 Pinery PD Plan. Each final plat will indicate locations of private local trails, if present, within the final plat and their connections with regional trails.
- 18. <u>School Sites Transfer/Grading</u> The final configuration and transfer of school sites to the Douglas County School District will occur with the platting of adjacent residential developments. The Douglas County School District may request transfer of the school site east of State Highway 83 prior to platting of the adjacent residential area, only after Senior has final platted at least one hundred twenty-five (125) equestrian estate lots east of State Highway 83. If the Douglas County School District requests transfer of the school site prior to platting of the adjacent residential area, the School District shall be responsible for platting the school site or obtaining a subdivision exemption prior to Senior's transfer of the land to the School District. Areas of dedicated school sites with slopes in excess of six (6) percent will be overlot graded by Senior, its successors or assigns, at a time agreed upon with the Douglas County School District.
- 19. <u>School Sites Floodplain</u> Senior will provide a twenty-five (25) acre junior high school site in PA 7, which site will be- located completely outside the designated one hundred (100) year floodplain.
- 20. <u>School Financing Regulations</u> Upon adoption by the Douglas County Board of County Commissioners of a uniform and equitable regulation for financing the construction of County-wide schools, Senior will agree to comply with such regulation.
- 21. <u>Sidewalks</u> Senior will provide, as a minimum, sidewalks on one (1) side of the street in all plats west of State Highway 83 that have a net density in excess of two (2) dwelling units per acre. Sidewalks will be provided, as a minimum, on one (1) side of the street in all plats east of State Highway 83, except for equestrian estate residential plats and estate residential plats where no sidewalks will be provided. Location of sidewalks will be submitted to the Douglas County School District for review and approval at final platting.

- 22. <u>Geologic Hazard Areas</u> The County and the School District relied upon information on the Colorado Geologic Survey Map of 1978, prepared by James M. Soule, to determine that portions of PA 2 and PA 9 may have a high risk of possible slope failure. If the current Colorado Geologic Survey Map, at the time of platting of PA 2 and PA 9, indicates that PA 2 and PA 9 are areas with high risk of slope failure, then Senior will have a geologic study of the areas identified with high risk of slope failure in PA 2 and PA 9 prepared by a qualified geotechnical engineer prior to final plat. The study will indicate that there is no severe risk of slope failure or that engineering may be done to mitigate potential impacts of slope failure. If engineering to mitigate slope failures in PA 9 would result in extra expenses to the school district, then the school site will be relocated, if requested by the Douglas County School District, to a portion of PA 2 that does not have a high risk of slope failure and PA 9 may be changed to single family residential by a Minor Plan Amendment.
- 23. <u>Drainage/Creek Crossing Design</u> Senior commits that the designs for major road or arterial crossings of Cherry Creek and major drainages will be submitted as part of the street plans to Douglas County for review and approval.
- 24. <u>Master Drainage Plan</u> A Master Drainage Plan shall be provided at the time of submittal of a sketch/preliminary plan or site plan, for the entire basin affected by the plan under application. Such plans shall be consistent with the standards of Douglas County Storm Drainage Design and Technical Criteria.
- 25. <u>Overlot Grading</u> Senior will not overlot grade areas, prior to approval of a grading plan, as required by Douglas County at final plat or site plan. Roads or bridges being constructed in accordance with approved county plans, construction of county approved drainage improvements and grading of school sites, at the request of the school district, shall not be considered as overlot grading; however, Senior shall concurrently submit copies of such improvement plans to the Douglas County engineer for review and approval.
- 26. <u>Water Conservation</u> Design of landscaped areas adjacent to and part of the roadways will include water conservation practices, such as plantings with low water demand, native vegetation and efficient irrigation practices. Water conservation will also be encouraged in other common landscaped areas.
- 27. <u>Democrat Road Curve</u> Senior will dedicate to Douglas County an eighty (80) foot right-ofway to relocate the Democrat Road curve along the outer boundaries of Planning Area 67 in order to provide a curve radius of six hundred and fifty (650) feet. Senior will dedicate said right-of-way and improve the curve, including paving, concurrent with the final platting of Planning Area 67 or at the issuance of a residential building permit for the two hundred fiftieth (250th) lot within Planning Areas 60, 63, 64, 65, 66 and 67, whichever occurs first.
- 28. <u>Temporary Access</u> Senior agrees to provide Douglas County with a temporary easement for access from The Pinery Filing No. 7A through Planning Areas 66 and/or 67. The location of the access must be mutually agreed upon by Senior and Douglas County. The access shall be constructed and maintained by, and be the sole responsibility of Douglas County. Douglas County agrees to terminate the access upon the platting of Planning Areas 66 and 67, or any portions thereof, at Senior's request, if the access is not maintained or use of

the access harms Senior's adjacent properties. Senior will not be responsible for providing any substitute, alternate or relocated access and Douglas County will not delay or deny any requests to develop Planning Areas 66 or 67 because of the temporary access.

29. High Prairie Drive - High Prairie Drive is to be constructed approximately in the existing Democrat Road location adjacent the southern boundary of the Misty Pines Subdivision. The design of High Prairie Drive shall, to the extent practical, minimize earthwork cuts and fills by following natural existing contours of the land. The design shall also attempt to mitigate impacts due to disturbance of existing vegetation and trees and impacts to Misty Pines properties. The Misty Pines Homeowners Association shall be allowed to participate in the development and evaluation of alternative proposed High Prairie Drive designs prior to submittal of such plans to the County for approval. Final design of High Prairie Drive adjacent to Misty Pines shall include a landscape plan, prepared by a Colorado landscape architect, to mitigate the visual impacts of High Prairie Drive. Existing eight (8) foot to twenty-five (25) foot high trees, that need to be removed for the construction of High Prairie Drive may, when practical, be transplanted and maintained for one (1) growing season along the north side of the proposed High Prairie Drive adjacent to Misty Pines. Existing Ponderosa Drive and existing Selly Road shall be reconstructed at their points of intersection with High Prairie Drive, if necessary, to improve the design of High Prairie Drive.

Prior to the preliminary platting of any High Prairie Farms filing which would extend High Prairie Drive beyond its intersection with Irish Pat Murphy Drive, Senior agrees to coordinate with the Misty Pines Homeowners Association to address the potential Ponderosa Drive traffic short-cutting problem. Senior acknowledges that Misty Pines residents have suggested two possible solutions, in the following order of priority:

- a. Extend High Prairie Drive (if not to its full cross-section, at least with twenty-four (24) feet minimum pavement width), to complete the loop to existing North Pinery Parkway.
- b. Reconstruct the Ponderosa Drive cross intersection at North Pinery Parkway to replace it with two offset tee intersections.
- 30. <u>In Lieu of Democrat Road Curve</u> improvements will be made to the Democrat Road Curve, as specified above (Mitigation, NO. 27), or in lieu thereof, the equivalent of \$185,000.00 will be donated to Douglas County upon request of the County Commissioners, to be used for road improvements as directed by the County Commissioners.
- 31. <u>County Regulations</u> Senior and Douglas County agree that any off-site mitigation/impact fee and service cost recovery regulations, guidelines or other authority of general applicability adopted or promulgated by the County shall apply to The Pinery if such regulations, guidelines or other authority are of general applicability to the development of all other land in the County. Nothing herein shall restrict the police power of the County to enact regulations concerning the use and development of land within Douglas County.

Commitments Specific to 19th Amendment

- 1. A lot of size and location suitable to the Regional Transportation District (RTD) shall be dedicated to RTD for use as a Park-n-Ride facility. Such lot size and location shall be determined to the satisfaction of RTD at the time of preliminary plan review for Planning Area.
- 2. An internal pedestrian system consisting of attached and detached walks within rights-ofway or easements shall be delineated at preliminary plan review. Easements will be established at final plat, if determined necessary. The system will link all areas of the residential and commercial development to the Cherry Creek trail via connections to the Fonder Draw trail and the future Douglas County Cherry Creek trailhead.
- 3. Prior to approval of the first preliminary plan within the boundaries of the 19th Amendment, the Developer, its successors and assigns shall provide a comprehensive weed management plan covering all open space and undeveloped areas within the preliminary plan, for review and approval by Douglas County. Implementation of the weed management plan shall be the responsibility of the Pinery Commercial Metropolitan District 1 or 2 or a business owners association.
- 4. A master landscape and pedestrian framework plan for arterial and collector level roadways, following the guidelines set forth in the Pinery Village Design Guidelines (Article VI, Section P herein) shall be submitted to Douglas County for review and approval prior to the submittal of the first preliminary plan north of North Pinery Parkway. The plan shall provide for water conserving landscape materials and irrigation systems and shall address phasing and installation of plant material, grading, amounts, types and location of landscape material, street furniture, sidewalks and trails. The plan may be amended if approved by Douglas County through the final plat and site improvement plan review process.
- 5. A preliminary landscape plan for buffering that portion of Pinery Commercial area located north of North Pinery Parkway from Highway 83 shall be provided to Douglas County at the time of the first preliminary plan for the area north of North Pinery Parkway. This preliminary landscape plan shall address landscape treatment and buffering along the entire length of Highway 83 frontage (Highway 83 Buffer Area). Landforms and plant material shall be utilized to provide screening and buffering of portions of the development, while maintaining appropriate visibility to the Pinery Conm1ercial Area uses. The landscape buffer shall be a minimum of twenty (20) feet in width, except that for twenty percent (20%) of the frontage of each planning area, it shall be a minimum of forty (40) feet in width. The landscape buffer area shall be established in tracts to be owned and maintained by the Developer, its successors and assigns or the Pinery Commercial Metropolitan Districts Nos. 1 or 2. The preliminary landscape plan shall address phasing and timing of installation of the buffer area improvements, to the satisfaction of Douglas County.
- 6. A preliminary landscape plan for buffering Planning Areas 39 and 40-B located south of North Pinery Parkway from Highway 83 shall be provided with the first preliminary plan for the area south of North Pinery Parkway. Landforms and plant material shall be utilized

to provide screening and buffering of the residential portion of the development, while maintaining appropriate visibility to the Pinery Commercial Area uses (Planning Area 40-B). The landscape buffer shall be a minimum of twenty (20) feet in width across the entire length of Highway 83 frontage for Planning Area 40-B, and shall be a minimum of seventy-five (75) feet in width along the entire length of Highway 83 frontage for Planning Area 39. The landscape buffer area shall be established in tracts to be owned and maintained by the Developer, its successors and assigns or the Pinery Commercial Metropolitan Districts Nos. 1 or 2. The preliminary landscape plan shall address phasing and timing of installation of the buffer area improvements, to the satisfaction of Douglas County.

- 7. The Town Center within Planning Area 40-A and 40-B shall integrate high-quality architecture, strong pedestrian linkage, design features, improvements and amenities as described within the Pinery Village Design Guidelines (PVDG) for the purpose of creating an attractive and vibrant community gathering space and center. The principal pedestrian and community gathering feature shall be based upon the design options as described within the PVDG and shall include a plaza or pedestrianized street design scheme as further described within the PVDG. Buildings on lots within Planning Area 41 which front upon the east-west road separating Planning Area 41 from Planning Area 40 (aka Collector Road A) shall be subject to Town Center Architectural and Site Design Standards. Buildings on lots within Planning Area 41 which do not front upon Collector Road A shall be subject to Business Park architectural and site design standards as included in the PVDG.
- 8. The Cherry Creek trailhead will be relocated to the west of its existing location at no cost to Douglas County by the Developer, its successors and assigns. The relocation of the trailhead shall be assured through a subdivision improvement agreement for the first final plat within Planning Area 38. The trailhead area shall be dedicated, upon request, to Douglas County.
- 9. Developer, its successors, and assigns will provide the right-of-way for all public roadways within the Pinery Commercial area at no cost to Douglas County.
- 10. Developer, its successors, and assigns or the Pinery Commercial Metropolitan District 1 or 2, at their expense, will construct North Pinery Parkway (full width per Douglas County Criteria, may be phased) from the intersection of Highway 83 to the western edge of the proposed trailhead access road intersection at their expense and at no cost to Douglas County.
- 11. Douglas County shall cause the construction of North Pinery Parkway from the west side of the intersection of the Pinery trailhead access road to and across Cherry Creek including the required Cherry Creek bridge structure. The Developer, its successors, and assigns shall only be required to dedicate the right-of-way for this portion of the roadway.
- 12. Any slope, construction, and/or drainage easements required for the County's portion of construction of North Pinery Parkway shall be granted to the County at no cost to Douglas County within ninety (90) days of written request by Douglas County.
- 13. The Developer, its successors, and assigns or the Pinery Commercial Metropolitan District 1 or 2, at their expense, will construct all proposed public roadways (full width per Douglas County criteria, may be phased) with the exception of any portion of North Pinery

Parkway west of the western edge of the trailhead access road intersection and unconstructed portions of Collector Road B south of the proposed temporary cui de sac adjacent to Planning Area 39 and unconstructed portions of Collector Road B north of the proposed temporary cul de sac north of Piney Creek Drainage within the Pinery West Development at no cost to Douglas County.

- 14. At such time as right-of-way for Collector B is dedicated within or adjacent to Planning Area 39, the right-of-way shall be established in its entirety from North Pinery Parkway (NPP) to the southerly boundary of the Planned Development. Sufficient right-of-way necessary to provide access to uses within Planning Area 39 ("Initial Road Segment") shall be platted and constructed as part of the first final plat. Additional right-of-way, extending from the Initial Road Segment to the southerly Planned Development boundary ("Planning Area 39 ROW Extension") shall be dedicated to the Pinery Commercial Metropolitan District 1 or 2 ("District") for use as future public right-of-way, at no cost to the District or Douglas County. The District shall own and maintain the Planning Area 39 ROW Extension. At any time following approval of the final plat containing the Planning Area 39 ROW Extension and 14-B within ninety (90) days of written request by Douglas County, at no cost to Douglas County.
- 15. At such time as right-of-way for Collector B is dedicated within or adjacent to Planning Areas 42 and/or 43, the right-of-way shall be established in its entirety from the southerly boundary of Planning Areas 42 and/or 43 to the northerly boundary of the Planned Development. Sufficient right-of-way necessary to provide access to uses within Planning Areas 42 and/or 43 ("Initial Road Segment") shall be platted and constructed as part of the first final plat. Additional right-of-way, extending from the Initial Road Segment to the northerly Planned Development boundary ("Planning Area 42 and/or 43 ROW Extension") shall be dedicated to the Pinery Commercial Metropolitan District 1 or 2 ("District") for use as future public right-of-way, at no cost to the District or Douglas County. The District shall own and maintain the Planning Area 42 and/or 43 ROW Extension. At any time following approval of the final plat containing the Planning Area 42 and/or 43 ROW Extension and within ninety (90) days of written request by Douglas County, the District shall convey the Planning Area 42 and/or 43 ROW Extension to Douglas County, at no cost to Douglas County.
- 16. Developer, its successors, and assigns shall dedicate to the Colorado Department of Transportation (CDOT) any necessary right-of-way, at no cost to CDOT, for any required improvements to Highway 83 as a result of any new access points to Highway 83. This dedication shall be identified at the preliminary plan and conveyed by separate document at final plat for each affected area. Such improvements shall be at the Developer's cost and shall be guaranteed through a subdivision improvement agreement.
- 17. Developer, its successors, and assigns or the Pinery Commercial Metropolitan District 1 or 2, at their expense, shall construct any required acceleration/deceleration turn lanes per Douglas County and/or CDOT criteria at the intersection of North Pinery Parkway and Highway 83 as directed by Douglas County and/or CDOT. This construction shall occur at such time as warranted by the traffic study for Pinery Commercial as approved by Douglas County.

- 18. Developer, its successors, and assigns or the Pinery Commercial Metropolitan District 1 or 2, at their expense, shall make the required traffic signal improvements/modifications to the intersection of Highway 83 and North Pinery Parkway, as directed by CDOT, at no cost to Douglas County or CDOT. Signal improvements shall occur at such time as warranted by the traffic study for Pinery Commercial as approved by Douglas County.
- 19. Developer, its successors, and assigns or the Pinery Commercial Metropolitan District 1 or 2, at their expense, shall make necessary improvements to the east side of the intersection at Highway 83 and North Pinery Parkway for the purpose of aligning to the intersection on the west side of Highway 83, as depicted on the proposed construction drawings associated with the appropriate final plat, and at the direction of Douglas County.
- 20. Developer, its successors, and assigns or the Pinery Commercial Metropolitan District 1 or 2, at their expense, shall provide all traffic signal designs and installations adjacent or internal to the site for any intersections meeting signal warrants at no cost to Douglas County.
- 21. Developer, its successors, and assigns shall cause the updating of the existing traffic study for each land use application, upon request of Douglas County. The update shall be submitted concurrently with the preliminary plan, final plat, or site improvement plan submittal, or as otherwise requested by Douglas County, for each development area.
- 22. A site improvement plan for the commercial plaza as described in Article VI, Section P of the Pinery Planned Development Development Guide shall be submitted concurrent with the site improvement plan for the first building adjacent to or fronting such plaza. Construction of the plaza may occur in no more than two (2) total phases.
- 23. Developer, its successor and assigns shall provide and maintain wildlife habitat mitigation within both the north and south side of the Fonder Draw corridor, and in the westernmost portion of Planning Area 39, west of the proposed alignment of Collector Road

B. Fifteen (15) trees and thirty (30) shrubs, chosen from species approved by the Division of Wildlife, shall be planted for wildlife habitat along Fonder Draw; and an additional fifteen (15) trees and thirty (30) shrubs shall be planted for wildlife habitat in and around the detention area in Planning Area 39, west of Collector Road B alignment. Plans for such plantings shall be submitted to Douglas County at the time of preliminary plan review for Planning Area 39. The installation of the trees and shrubs shall be guaranteed through the inclusion of the landscape plan within the subdivision improvement agreement for the first final plat in Planning Area 39.

24. Developer, its successors, and assigns, or the Pinery Commercial Metropolitan District 1 or 2, at their expense, shall provide Douglas County School District with a two (2) acre site for a School District administration building. The location of the building site shall be within Planning Area 38 or an alternate Business Park location, as determined at the discretion of the Developer, its successors and assigns. Such school site location shall be established and conveyed through the subdivision review and approval process for any land area within Planning Areas 38, or 41, 42 and 43.

- 25. Developer, its successors and assigns shall undertake a burrowing owl study in accordance with established practices prior to construction activities which commence between March 15 and October 31 in any area containing a prairie dog colony.
- 26. The Developer, its successors and assigns shall perform an initial survey of the property for active raptor nesting sites prior to commencement of initial, major grading activity, if such grading activity is to occur between February 15 and August 31, and shall provide a copy of such study to the Colorado Division of Wildlife (DOW), with adequate time for their review and comment, prior to undertaking the grading activities. A copy of such study shall also be provided to Douglas County.
- 27. The Developer, its successors and assigns shall provide, construct, own and maintain park improvements for public use, at no cost to Douglas County, including a two (2) acre offleash dog park within Planning Area H, in the general vicinity of Planning Area 38, inclusive of improvements, a 0.21 acre tot-lot within Planning Area 38, inclusive of improvements, 1.5 miles of paved trail, and 1/2 mile of crusher fine trail. Expenditures by the Developer for these improvements shall at a minimum meet the cost estimate of \$774,000 shown in the table below. The location of these improvements shall be established through the preliminary plan and final plat review processes. Construction plans for the improvements shall be submitted to Douglas County for review and approval. The timing of installation of the facilities shall be determined to the satisfaction of Douglas County during the subdivision review processes for land areas which include the identified improvement and shall be guaranteed by a subdivision improvement agreement.

| Residential Units | Acres/unit | Total Ac. | Value/Ac | Total Value |
|----------------------------------|------------|--------------|----------------------------------------|--------------|
| 86 | 0.045 | 3.87 | \$ 200,000.00 | \$774,000.00 |
| | | | | |
| Land Dedication | | | 1.1.1.1.1.1.1.1.1.1.1.1.1.1.1.1.1.1.1. | |
| ltem | Area | Value/ac | Total Value | |
| Dog Park | 2 | \$200,000.00 | \$ 400,000.00 | |
| Tot Lot | 0.21 | \$200,000.00 | \$ 42,000.00 | |
| Trails | 3.9 | \$200,000.00 | \$ 780,000.00 | |
| | | | \$ 1,222,000.00 | |
| Improvements | | | | |
| Dog Park | | | \$ 110,000.00 | |
| Tot Lot | | | \$ 50,000.00 | |
| Trail= (1.5 mile paved) | | | \$ 174,240.00 | |
| Trail= (.5 mile crusher fine) | | | \$ 21,120.00 | |
| | | | \$ 355,360.00 | |
| Total Land and Improvement Do | dications | | \$ 1,577,360.00 | |
| Total Required Dedications | | | \$ 774,000.00 | |
| Dedications in Excess of Require | ments | | \$ 803,360.00 | |
| | | | | |

Pinery PD 19th Amendment ZR07-006 Parks and Open Space Dedication Requirements

Note: Dedications in excess of requirements shall be applied to any future dedication requirements in the Pinery PD.

C. County Certification

TILS 1 9007911 - 04/03/90 16:00 - RETA A. CRAIN DOUGLAS CO. COLO. CLERK & RECORDER .1 20/ 162 B0905 - P0055 -\$810.00 County Certification c. This zoning and amendment request has been reviewed and found to be complete and in accordance with the Motion Number M-909-375 dated August 8, 1989 (See Article 1) approving the Planned Development and all applicable Douglas County Regulations (Amended 07/07/86) ĥĘ Isbibners, Chairman Board of County Dale of Signature: STATE OF COLORADO 55. COUNTY OF DOUGLAS I hereby certify that this Development Plan, and Guide was filed in my office on this <u>3RD</u> day of width, 1990, A.D. at <u>16.60</u> o'clock arm./p.m., and was recorded per Roception No. <u>Yco 2911</u>, Book <u>505</u>, Page <u>36</u>. <u>Sophy</u> Clerk and Recorder UNCLER UNCLEASE TO Resale Not For Resale 19.00

Article III: General Provisions

A. Application

Provisions of this Development Guide shall apply to the undeveloped portions of The Pinery, east and west of State Highway 83, along with several tracts of land within platted subdivisions presently owned by Senior, as illustrated on the PD Major Plan Amendment/Rezoning Map (hereinafter referred to as the "PD Plan"). The tracts of land which are covered herein, which are, e in previously platted areas are as follows: The Pinery Tract Filing 3; The Pinery Tract 2, Filing 19; The Pinery Business District - five and 271/1000 (5.271) acres of Filing 6; The Pinery Multi-family District - twenty-three and 238/1000 (23.238) acres of Filing 6A and Lots 2 and 3 of the Szymanski Subdivision.

The Development Guide shall not control the use of property or effect the rights of property owners within the previously platted portions of The Pinery, which are as follows: Filing 1, 1A, 19 (except Tract No. 2), 1C, 2, 2A, 28, 3 (except Tract No. 1), 3 Amended, 3 - Resubdivision of Lots 20 and 21, Block 3, 3A, 38, 3C, 3D, Filing 4, 4A, 5, 5 Amended, 6 (except Business District), 6 Amending Lots 226, 227 to 228 Filing 6, Filing 6A (except Multi-family District), Filing 7 and 7 Amended, 8, EA and 8 - Replat of Lot 114 and Townhouse Development - Amended - Filings 1 and 1A.

The Development Guide for Pinery Filing 8B was approved by the Douglas County Commissioners on December 3, 1984 and is the controlling document for Filing 8B (See Book 559, Page 758 to 780, recorded January 30, 1985).

Provided, however, that this provision shall not limit, affect or preclude in any way the ability of Senior to extend the provisions of this Development Guide to other land as provided for in the Douglas County Zoning Resolution.

The legal description for all areas covered by this Guide are contained in Exhibit C. Please see these for any exceptions which may not be contained within the PD Plan.

B. Authority

This Development Guide is authorized by Part II, Section 14 Section 15 - Planned Development District of the Douglas County Zoning Resolution adopted pursuant to the Colorado Planned Unit Development Act of 1972.

C. Adoption

The adoption of this Development Guide shall evidence the findings and decision of the Douglas County Board of Commissioners that this Development Guide for the Pinery West Eleventh Amendment to the PD Plan is in general conformity with the Douglas County Master Plan; is authorized by the provision of Part II, Section 14 Section 15 of the Douglas County Zoning Resolution; and that such Part II, Section 14 Section 15 and this Development Plan comply with the Colorado Planned Unit Development Act of 1972, as amended.

D. Relationship to County Regulations

The provisions of this Development Guide shall prevail and govern the development of The Pinery provided, however, that where the provisions of this Development Guide do not specifically address a particular subject, the relevant provisions of the Douglas County Zoning Resolution, as amended, or any other applicable resolutions or regulations of Douglas County, shall be applicable.

E. Enforcement

To further the mutual interest of the residents, occupants, and owners of the Planned Development and of the public in the preservation of the integrity of the Plan, the provisions of this Development Plan and Guide relating to the use of the land and the location of common open space shall run in favor of Douglas County and shall be enforceable at law or in equity by the County without limitation on any power or regulation otherwise granted by law.

Article IV: Control Provisions

A. Transfer of Density

The maximum number of residential dwelling units shall be the number as established within all residential land use categories as set forth in the Pinery Planned Development (PD), except as provided below. The total number of permitted dwelling units within one or more Planning Areas may be increased through a transfer of dwelling units from one or more other Residential Planning Areas, up to a maximum of twenty (20) percent for any one particular Planning Area. The transfer of dwelling units shall be considered a minor amendment of the PD as provided for in this Development Guide. The resulting PD amendment shall be monitored at the Planning Department as provided for herein. At the time the total number of dwelling units approved by Douglas County Commissioners for all of The Pinery as set forth in the PD is attained, any remaining undeveloped land in any residential Planning Area shall be held under residential zoning and shall be subject to a Major Amendment to the PD.

B. Density Reserve

An additional one hundred and thirty (130) units are available in a density reserve pool to be transferred to only the following Planning Areas: 59, 60, 63, 64, 65, 66, and 67. A density transfer from this reserve pool, as provided, shall be allowed at preliminary or final plat if the transfer of density of density increases the total Planning Area density by more than twenty (20) percent then a minor adjustment will be required.

C. Planning Area Boundaries

The Planning Area boundary is the boundary as shown in the PD Plan. Modifications in Planning Area boundaries and arterial and collector street modifications may be accomplished by the developer at the time of Preliminary Plan review, without any amendment to this Guide or to the Plan itself.

D. Road Alignments

The PD Plan is intended to depict general locations of roads and Planning Areas. In granting Preliminary Plan approval, the Planning Department or Board of County Commissioners shall allow modifications for the purpose of establishing:

- 1. Final road alignments.
- 2. Final configuration of lot and tract sizes and shapes.
- 3. Final building envelopes.
- 4. Final access and parking location.
- 5. Landscaping adjustments and drainage improvements/layout

E. Borrow Sites

Any area within The Pinery, except public school, park and open space land may be used by Senior and its assigns as a borrow site for construction materials. However, dedicated land may be used for borrow sites with prior authorization from Douglas County. If lands proposed for dedication (as shown on the PD Plan) are to be used for borrow sites, prior authorization from Douglas County shall be obtained. No material from a borrow site shall be used for commercial purposes outside The Pinery. Uses permitted for borrow material within The Pinery shall include, but not be limited to, overlot fill, street subbase and base course, utility bedding, foundation backfill, floor subbase and landscaping. Use of borrow sites shall comply with the erosion control standards of The Pinery East Metropolitan District. However, if The Pinery East Metropolitan District has not adopted erosion control standards, use of the borrow sites shall comply with Douglas County's erosion control criteria. If both criteria are in effect, the most restrictive shall apply. Once a borrow site becomes permanently inactive, it shall be reclaimed in accordance with all applicable Douglas County regulations, as amended, by the extractor or the landowner, including regarding and reseeding with appropriate native vegetation.

Article V: Definitions

A. Word Usage

In the interpretation of this Guide, the provisions and rules of this section shall be observed and applied, in conjunction with the provisions of the Douglas County Zoning Resolution, as may be amended, except when the context requires otherwise:

- 1. Words used or defined in one tense or form shall include other tenses and derivative forms.
- 2. The masculine gender shall include the feminine and thee feminine shall include the masculine.

B. Definitions

- 1. <u>Abutting</u> Having a common border with, or being separated from such common border by an alley or easement.
- 2. <u>Adjacent</u> when used to indicate land in the immediate vicinity of a parcel or lot, means land which shares a boundary line with the parcel or lot in question.
- 3. <u>Apartment House</u> A residential structure containing three (3) or more dwelling units for non-transient residency on a rental or lease basis.
- 4. <u>Arterials, Major</u> Arterials which are defined as major in The Pinery include Jordan Road, North Pinery Parkway (west of SH83) and Crowfoot Valley Road.
- 5. <u>Arterials, Minor</u> Arterials which are defined as minor in The Pinery include Village Road extended and the North Pinery Parkway (east of SH83).
- 6. <u>Buffer</u> A unit of land which may be required between land uses to eliminate or minimize negative effects of conflicts between them. Buffers may include a combination of natural and/or man-made berming, natural and/or improved landscaping, entryway features, fences, wall and passive open space uses such as trails. Buffer areas shall be kept free of buildings, parking and storage areas. Such open space buffer shall be provided by the developer whose project establishes the land use situation requiring the open space buffer.

If a buffer was previously provided by an adjacent property, whether or not part of the parcel or project, such buffer shall not be required.

If the projects establishing open space buffer requirements are separate by a public street right-of-way or private street easement, only the standard street setback shall be required.

- <u>Building Line</u> A line on a lot, generally parallel to a lot line or road right-of-way line, located a sufficient distance therefrom to provide the minimum setbacks required by this Guide, The building line delineates the area in which building are permitted subject to all applicable provisions of this Guide.
- 8. <u>Building- Principal or Main</u> A building or buildings which may contain more than one (1) dwelling unit, in which is conducted one or more of the principal permitted uses of the lot or

project in which it is situated and including areas such as garages, carports and storage sheds, which are attached to or architecturally integrated with the principal building.

- 9. <u>Building Setback</u> The distance between the building line and the adjacent street right-ofway property line, private street easement line or external parcel boundary. In the case of attached dwellings, building setbacks shall apply only to the outermost extremities of the total building. (See definition of Setback)
- 10. <u>Caretaker Residence</u> A dwelling unit accessory to any building arranged, designed and intended for occupancy by a person or persons owning, employed in or dealing with, and responsible for security and maintenance of such building or the uses permitted therein.
- 11. <u>Child Care Center/Nursery School/Day Care Centers</u> A facility by whatever name known, which is maintained for the whole or part of a day on a regular basis for the care of cumulatively six (6) or more children under the age of sixteen (16) years and not related to the owner, operator or manager thereof on a full-time basis plus two (2) children on a part-time basis. Full-time shall be seven (7) hours or more whether such facility is operated with or without stated educational purposes. The term shall include facilities commonly known as "day care centers", "day nurseries", "nursery schools", "kindergartens", "preschools", "play groups", "play schools", "day camps", "summer camps" and "day centers" for children.
- 12. <u>Club</u> The association of individuals joining together for social interaction or some other common objective. It is an association with limited membership controlled by its members into which admission cannot be obtained by any person at his pleasure, or in which property is actually owned or secured in common or held for the benefit of the members.
- 13. <u>Commercial Retail</u> A commercial use characterized by the selling of tangible goods, wares and merchandise directly to the consumer and not typically for resale including, but not limited to, such uses as drug stores, department stores, discount stores, banks and financial institutions, groceries and automobile service stations, including gas pumps.
- 14. <u>Commercial Service</u> A commercial use characterized by the selling of services and intangibles directly to the consumer including, but not limited to, motels, hotels, restaurants and similar uses.
- 15. <u>Community Use</u> A use or facility which provides for recreational, educational, cultural or entertainment needs of the development within which the land area is located, for the benefit of the user of that development, or in the case of a public use or facility, for the benefit of the larger community.
- 16. <u>Conventional Residential Development</u> A form of development consisting of lots and buildings wherein each lot fronts on a street; buildings conform to traditional front, side and rear yard requirements; and commonly owned and special use areas, if ally, are secondary and supplementary to the development design.
- 17. <u>Corral, Private</u> An accessory structure to a residence for the keeping of riding animals residing on the premises or in the development for use by the residents and their guests and not for the purpose of profit.

- 18. <u>Density, Gross</u> A ratio of number of dwelling units per acre calculated by dividing the number of dwelling units within the boundary of one or more Residential Planning Areas or portion thereof by the number of acres contained within the Planning Area(s) or portion thereof, including all land within said Planning Area(s) or portion thereof reserved or dedicated for open space, recreation, educational, community and public use, including public street rights-of-way and private street easements.
- 19. <u>Development</u> Any man made change to improved or unimproved real estate including, but not limited to, buildings, structures, mining, dredging, filling, grading, paving, excavation or drilling operations.
- <u>Douglas County Sign Regulations</u> The Sign Regulations adopted by Douglas County as part of the Douglas County Zoning Resolution on November 15, 1982 and the amendments thereto adopted February 2, 1987, codified as Part II, Section 19 of the Douglas County Zoning Resolutions.
- 21. <u>Dwelling</u> A building used primarily for residential occupancy, but excluding therefrom mobile homes, hotels, motels, tents, seasonal vacation cabins and other buildings designed or used primarily for temporary occupancy.
- 22. <u>Dwelling Unit, Atrium</u> An alternative type of single family detached or attached dwelling unit in which tile private individual open space associated with each dwelling unit is consolidated into a private yard surrounded by building or walls forming an atrium. This atrium replaces the conventional front, side and rear yards associated with traditional single family detached dwelling units.
- 23. <u>Dwelling Unit, Clustered Single Family</u> A type of single family detached or attached dwelling unit development which combines reduced lot size with compensation amounts of open space within the proposed development.
- 24. <u>Dwelling Unit, Multi-family</u> A type of dwelling unit designated for and occupied by more than four (4) families each in spate areas within one (1) structure.
- 25. <u>Dwelling Unit, Patio</u> An alternative type of single family detached or attached dwelling unit in which the private individual open space associated with each dwelling unit is consolidated into a garden or patio area commonly located toward the side or rear of the lot. This patio area replaces the conventional front side and rear yards associated with traditional single family detached dwelling units.
- 26. <u>Dwelling Unit. Single Family</u> A dwelling unit type which includes both single family detached or attached dwelling units.
- 27. <u>Dwelling Unit, Single Family Attached</u> A type of dwelling unit designated for and occupied by not more than four (4) families each in separate areas within one (1) structure.
- 28. <u>Dwelling Unit, Single Family Detached</u> A type of dwelling unit designated for and occupied by not more than one (1) family and having no roof, wall or floor in common with any other dwelling unit.

- 29. <u>Dwelling Unit, Townhome</u>- A type of single-family attached or multi-family dwelling unit in which each single unit goes from ground to roof and is separated from other townhome dwelling units by a common wall. Each townhome dwelling unit has individual outside access. Although townhome dwelling units have no side yards, front and rear yards can exist.
- 30. <u>Equestrian Training Facilities, Private</u> An accessory use to a residence consisting of an outdoor area used by horses for training or exercise purposes including, but not limited to, riding rings, jumps and paddocks.
- 31. <u>Dwelling Unit. Zero (0) Lot Line</u> An alternative type of single family detached dwelling unit which is situated on a lot so that one or more sides rest directly on the boundary line of the lot.
- 32. <u>Exterior Storage</u> Outdoor storage of fuel, raw materials, products and equipment. In the case of lumber yards, exterior storage includes all impervious materials stored outdoors.
- 33. <u>Family</u> A group of persons living together as a single housekeeping unit who are related by blood, marriage or adoption or an unrelated group of not more than three (3) persons living together as a single housekeeping unit and who share the use of common facilities.
- 34. <u>Fence</u> An enclosing structure other than part of a building of sufficient strength and dimension to prevent straying from within or intrusion from without.
- 35. <u>Gasoline Service Stations</u> A building or premise in or on which principal use is the retail sale of gasoline, oil or other fuel for motor vehicles and which may include, as an incidental use only, facilities used for polishings, greasing, washing or otherwise cleaning or light servicing of motor vehicles but may not include liquefied petroleum gas distribution facilities, facilities for major repairs, wrecker services or rental operations.
- 36. <u>Group Care Facilities</u> A facility where three (3) or more persons are provided supervision and a planned treatment of counseling, therapy or other rehabilitative social services in a family environment. Such residence must be licensed by or operated by a federal, state, county or local/judicial/health/welfare agency or serve only referrals from such agencies as group care facilities, group foster care, children's homes, halfway houses, rehabilitative centers, maternity or senior citizen homes.
- 37. <u>Household Pets</u> Any species of animal completely kept as a pet, as a custom in the community, within households, not of a type commonly raised as livestock on a farm, and the keeping of which is not prohibited by county ordinance.
- 38. <u>Loading or Unloading Space</u> An off-street space or berth on the same site with a building or contiguous to a group of buildings for the temporary parking of a commercial vehicle while loading or unloading merchandise or materials.
- 39. <u>Lot</u> A lot is a portion of a subdivision intended as a unit for transfer of property ownership or for development and designated as a lot on a recorded plat or, in the absence thereof, on a plat on file in the office of the Douglas County Assessor.

- 40. Lot Area, Minimum The total area within the property lines of the lot, excluding adjacent rights-of-ways.
- 41. Lot Boundary Any line separating a lot from a street, alley, another lot or any other land not part of the lot.
- 42. Lot, Corner Lot A lot situated at the junction of two (2) or more intersecting streets.
- 43. <u>Lot Line, Front</u> The property line dividing a lot from a street or highway and there shall be only one (1) front lot line.
- 44. Lot Line, Rear The line opposite the front lot line.
- 45. Lot Line, Side Any lot lines other than front lot lines or rear lot lines.
- 46. <u>Open Space</u> Public or private land and aquatic areas which are required, regulated or managed to protect the natural environment and significant cultural resources, provide recreation opportunities, shape the pattern of development or any combination thereof, including but not limited to natural and landscaped common areas, drainage ways and elements with a limited number of buildings and accessory uses compatible with the intended use.
- 47. <u>Open Space Common</u> The total area and structures which are designed, designated and maintained for common use and enjoyment by the owners of the project(s) and their tenants, employees, etc., such as recreation areas and facilities, private yards, landscaped areas, open space areas, drainage areas and natural areas.
- 48. <u>Parcel</u> The area within the boundary lines of a development.
- 49. <u>Park-n-Ride Facilities</u> A type of public transmit facility which allows for the parking of vehicles and bus shelters, storage and repair facilities excluded.
- 50. <u>Planning Area (PA)</u> Land use parcels identified by a circled number on the recorded PD Plan.
- 51. <u>Planning Zone</u> Land Use classification, identified by a circled letter on the recorded PD Plan, to which the developer commits a minimum acreage; the specific location of which will be determined during final plat of adjacent parcels.
- 52. <u>Principal Use</u> The specific primary purpose or activity for which land or any building thereon is designed, arranged or intended, or for which it is occupied or maintained.
- 53. <u>Project</u> One (1) or more lots planned, designed and developed as a unified entity, such as a condominium development, single family development, patio home or cluster development, commercial or office development. A project can include a Planning Area or portion thereof.
- 54. <u>Property Owner's Association</u> An association of property owners within a project(s) created to govern the area with powers including, but not limited to: the setting and

collection of expenses assessments from the members of the association, the control and maintenance of common areas and the enforcement of protective covenants.

- 55. <u>Public Use/Building</u> Uses which are owned by and operated for the public by a school district, special district, city, county, state or federal government.
- 56. <u>Public Utility</u> Every firm, partnership, association, cooperative, company, cooperation and governmental agency which is engaged in providing bus, electric, rural electric, telephone, telegraph, communications, gas, water, sewerage, television or street transportation services.
- 57. <u>Quasi-Public Use</u> Uses operated by recognized religious, philanthropic or educational institutions on a non-profit basis on which goods, merchandise and services are not provided for sale on the premises.
- 58. <u>Recreational Facilities</u> The following classes of recreational facilities have these meanings:
 - a. Public recreational facilities means public parks, swimming pools, golf courses and other such facilities owned or operated by or under the direction of a government agency, special or metropolitan district, or a nonprofit corporation which is considered public.
 - b. Private recreational facilities includes golf courses, tennis courts, swimming pools, country clubs or recreational facilities for fraternal organizations, all of which are owned and operated by either nonprofit organizations with a limited membership or by private persons who own the facilities and are the users of them.
 - c. Commercial recreational facilities include bowling alleys, health spas (swimming pools, tennis courts, miniature golf facilities, and the like, operated on a commercial basis for use by the paying public, excluding amusement parks.
- 59. <u>Residential Land Use Category</u> Major residential land use designations as indicated on the Third Major Plan Amendment/Rezoning (1989) and any amendments thereto. Residential land use categories include estate, single family, multifamily "A", multi-family "B" and multi-family "C".
- 60. <u>Restaurant/Fast Food</u> An establishment whose principal business is the sale of goods and/or beverages which are readily available: (1) within the restaurant building, (2) within a motor vehicle parked on the premises, or (3) off the premises as carry out orders and whose principal method of operation includes the following characteristics: food and/or beverages are usually served in inedible containers or in paper, plastic or other disposable containers.
- 61. <u>Riding, Hiking and Biking Trails</u> A trail or passageway arranged, designed and intended for use by equestrians, pedestrians or cyclists using nonmotorized bicycles.
- 62. <u>Right-of-Way or Passageway</u> An area or strip of land, either publicly or privately owned, over which a right-of-passage has been recorded for use by vehicles, equestrians or pedestrians.
- 63. <u>School</u> Elementary, junior and senior high schools as well as any public, parochial or private school for any grades between kindergarten and twelfth that is either accredited by the

Colorado Department of Education or recognized by the Department of Education or compulsory education.

This includes buildings used specifically for teaching or teaching related activities, such as administration, but not including ancillary school facilities such as maintenance areas, bus parking, storage yards or similar structures or areas.

- 64. <u>Service Industries</u> A use characterized by the selling of services, as opposed to the manufacture of products, such as repairing services, printing facilities, and recording studios.
- 65. <u>Setback</u> The distance extending across the full width or depth of the lot between the designated lot line and the nearest line or point of the building and parking lots where specified herein.
- 66. <u>Shopping Center</u> A group of retail and service establishments located in a complex which is planned, developed, owned or managed as a unit, with off-street parking provided on the property.
- 67. <u>SH83</u> State Highway 83
- 68. <u>Sign</u> A sign is any object or device situated outdoors which is used to advertise, identify, display, direct or attract attention to an object, person, institution, organization, business; product, service, event or location by any means including, words, letters, figures, designs, symbols, fixtures, colors, motion, illumination or projected images.

Signs do not include the following:

- a. Flags of nations or an organization of nations, states and cities, fraternal, religious and civic organizations.
- b. Merchandise, pictures or models of products or services incorporated in a window display.
- c. Time and temperature devices not related to a product.
- d. National, state, religious, fraternal, professional and civic symbols or crests.
- e. Works of art which in no way identify a product.
- f. Scoreboards located on athletic fields.
- 69. <u>Sign, Area Measurement</u> The area of a sign shall be measured in conformance with the regulations as herein set forth provided that the structure containing the sign, including stone monuments, wood structures, the backing or bracing of a sign shall be omitted from measurement. Decorative landscape elements including fences, walls and monuments which are integrated with the sign design shall not be included to determine sign area. Where there are not more than two (2) faces and where the faces are back-to-back, parallel or at less than a ninety (90) degree angle, the total area of all sign faces shall determine the area of the sign.
- 70. <u>Sign, Consolidated</u> A sign which serves as common or collective identification for two (2) or more uses on the same sign.

- 71. <u>Sign, Development</u> A temporary sign used by a builder or developer to announce or advertise property for sale, rent or lease.
- 72. <u>Sign, Development Center Identification</u> A sign which identifies a group of businesses and/or offices which form a development, business/office park or shopping center.
- 73. <u>Sign, Directional</u> A sign for the purpose of directing the public to a real estate development (existing or under construction), a community service use (such as, schools, parks, golf courses, equestrian centers or open spaces), a building or a facility within the PD Plan area.
- 74. <u>Sign, Entryway</u> A sign and/or monument which identifies the development through use of a sign which contains a name and/or logo.
- 75. <u>Sign Face</u> The surface of a sign upon, against or through which the message is displayed or illustrated. Sign face shall exclude elements considered to be structural or landscaping, such as fences, walls, stone monuments and the like.
- 76. <u>Sign, Identification</u> means and includes the following:
 - a. A name plate which establishes the identity of an occupant by listing his name and business or professional title.
 - b. A sign which establishes the identity of a building or building complex by name or symbol only.
 - c. A sign which indicates street address or combines name plate and street address.
 - d. A sign which identifies a use or facility such as a park, golf course, school or community center.
 - e. A commemorative sign, such as a cornerstone, memorial or plaque, when such is cut into a masonry surface or constructed of bronze or other incombustible material and is made an integral part of the structure.

As used herein the term "identification sign" shall not be construed to include a sign advertising a commodity service offered on the premises, other than to indicate only the business name.

- 77. <u>Sign, Political</u> A sign, banner, picture or other device either temporary or permanent in nature, which is intended to urge the voting public for support of a candidate, political party or political philosophy in any national, state, city or local governmental subdivision election or any combination thereof.
- 78. <u>Sign Structure</u> Any supports, uprights, braces or framework of a sign. Supports are further defined to be that portion of the supporting member or members extending from the ground level to the lowest point of the sign.
- 79. <u>Sign, Temporary</u> A sign, banner or other advertising device or display constructed of cloth, canvas, cardboard, wallboard, plywood or other light temporary material, with or without structural frame, intended for temporary display including, but not limited to, the following purposes, decorative displays for holidays, announcing a special event or promoting a

political campaign or special election. Time limitations for the use of a temporary sign are contained in Article VII, Section B.

- 80. <u>Sign, Time/Temperature/Date</u> A sign which displays the current time, outdoor temperature and/or date of the month.
- 81. <u>Solar Collector</u> Any of a variety of devices (e.g., flat plate concentrating, vacuum tube, greenhouse) used to collect solar energy and convert it to any other form of energy. Solar collectors are installed on roofs, walls or detached from a principal structure.
- 82. <u>Special Use (Uses Permitted by Special Review)</u> A use allowed in the indicated district only by permit issued by the Board of County Commissioners. Permission may be granted, granted with conditions or denied in accordance with the provisions of this Guide and the applicable provisions of the Douglas County Zoning Resolution, and as hereafter amended.
- 83. <u>Stable, Private</u> A building or portion thereof and accessory structures used to shelter and feed horses, which are used exclusively by the owners or occupants of the property upon which the stable is situated and their guests. No fee shall be charged for any service connected therewith.
- 84. <u>Story</u> The part of a building between the surface of a floor and the ceiling immediately above.
- 85. <u>Street Frontage</u> A lineal frontage or frontages of a lot or parcel abutting on a private or public street which provides principal access to or visibility of the premises.
- 86. <u>Street. Private</u> A privately owned access way generally not constructed to County specifications and not maintained by the County.
- 87. <u>Street, Public</u> A dedicated right-of-way constructed to County specifications for a stated design classification. It includes engineered drainage, based on the one hundred (100) year storm frequency, and all traffic control devices necessary for the safe movement of traffic. It is maintained by the County Department of Highways.
- 88. <u>Width of Lot</u> The distance parallel to the front lot line, measured between side lot lines through the part of the building or structure where the lot is narrowest.

Article VI: Land Use Regulations

A. Residential Planning Areas - General

- 1. <u>Intent</u> To provide for residential development and associated uses.
- 2. <u>Uses Permitted by Right</u>- Unless specifically stated elsewhere in this Article, the following uses are permitted by right in all Residential Planning Areas:
 - a. Single family detached dwelling units.
 - b. Attached or detached private garage.
 - c. Commonly associated accessory uses incidental to the principal use or building and located on the same site as the principal use or building including, but not limited to, storage sheds, private greenhouses, home occupations, private tennis courts and private swimming pools.
 - d. Household pets. (Number limited per Douglas County requirements.)
 - e. Private and/or common open space. Open space development standards shall apply, Article VI, Section L.
 - f. Private recreational uses, country clubs, golf courses, common horse stables and/or corral facilities (for use by occupants or owners within the development only), common recreational facilities including, but not limited to: tennis courts, swimming pools, and jogging, riding, hiking and biking trails. The Planning Department may require some level of site plan review for uses in this paragraph. Parks development standards shall apply, Article VI, Section L.
 - g. Parks, playgrounds and other recreational areas. Parks standards shall apply, Article VI, Section L.
 - h. Any other uses consistent with the purposes of this section and compatible with the uses set forth herein may be allowed at the discretion of the Planning Director. Other uses not itemized or not reasonably similar to those listed shall not be allowed unless and until the use is approved by the County according to the procedures for "Uses Not Itemized" contained within the Douglas County zoning Resolution, and as hereafter amended.
- 3. <u>Uses Permitted by Special Review</u>- Unless specifically stated otherwise elsewhere in this Article the following uses are permitted by special review in all Residential Planning areas:
 - a. Churches, church schools and synagogues.
 - b. Nursery schools and day/child care centers.
 - c. Group living care facilities.

- d. Public and quasi-public buildings and structures, such as police stations, fire stations, libraries and emergency care facilities.
- e. Caretaker's residences.
- 4. <u>Additional Restrictions</u>- For additional conditions which apply to specific locations within The Pinery, refer to Article VI, Section F.
- 5. <u>Development Standards</u> Unless specifically stated in this Article, the following standards apply to all Residential Planning Areas:
 - a. <u>Building Setback from Major Roads.</u> Building setback from major county arterials or from State Highway 83 (Parker Road) shall be a minimum of forty (40) feet.
 - b. <u>Conventional and Alternative Development Standards.</u> In the following sections of this Article, a distinction is made between "Conventional" (See Article VI, Section B) and "Alternative" Development Standards. Either of these forms of development, as defined for each Land Use Category, is permissible within a given Planning Area or portion thereof.

B. Equestrian Estate Residential Planning Area

- 1. <u>Intent</u> To provide for residential development of single family detached dwelling units and associated uses which may include the keeping of horses.
- 2. <u>Uses Permitted by Right</u> To those uses permitted in Article VI, Section A.2., add the following:
 - a. Private horse stable and/or corral including related equestrian training facilities. Provisions regulating the keeping of animals and livestock shall be contained in the covenants and Douglas County Zoning Resolution as hereafter amended.
 - b. Clustered single family detached dwelling units (See Alternative Development Standards, Article VI, Section B.5.)
- 3. <u>Uses Permitted by Special Review</u>- Those uses permitted in Article VI, Section A.3
- 4. Conventional Development Standards
 - a. <u>Building Setbacks</u>. The minimum principal building or accessory building setback from any public street right-of-way (excluding major county arterials), private street easement line or from any other property line shall be:

| | Dwelling Unit | Accessory Building |
|----------------|---------------|--------------------|
| Building Front | 50 feet | 50 feet |
| Building Sides | 25 feet | 20 feet |
| Building Rear | 40 feet | 20 feet |

- b. <u>Lot Area.</u> The minimum lot area (net) shall be one hundred thousand (100,000) square feet. However, the manicured, intensely irrigated lawn area shall be limited to six thousand (6,000) square feet per lot.
- c. <u>Building Height</u>. No buildings or structures within Equestrian Estate Planning Areas shall exceed thirty-five (35) feet in height.
- 5. <u>Alternative Development Standards</u>
 - a. <u>Alternative Standards</u>. Alternative standards shall apply where clustered single family detached dwelling units are built. No minimum lot size shall be required, but the maximum density shall be one (1) dwelling unit per two and one-half (2.5) acres over the entire project area. For example, for a Planning Area containing one hundred (100) acres, if the maximum of forty (40) dwelling units were clustered in an area of eight (8) acres, then the remaining ninety-two (92) acres would be devoted to open space.
 - b. <u>Building Setback</u>. The minimum principal building or accessory building setback from any public street right-of-way (excluding major county arterials), private street easement line or from any other property line shall be:

| | Dwelling Unit | Accessory Building |
|----------------|---------------|--------------------|
| Building Front | 30 feet | 30 feet |
| Building Sides | 15 feet | 15 feet |
| Building Rear | 15 feet | 15 feet |

c. <u>Building Height</u>. No buildings or structures within Equestrian Estate Planning Areas shall exceed thirty-five (35) feet in height.

C. Estate Planning Area

- 1. <u>Intent</u> To provide for residential development for single family detached dwelling units and associated uses.
- 2. <u>Uses Permitted by Right-</u> See Article VI, Section A.2.
- 3. <u>Uses Permitted by Special Review</u>- Those uses permitted in Article VI, Section A.3
- 4. <u>Conventional Development Standards</u>
 - a. <u>Building Setbacks</u>. The minimum principal building or accessory building setback from any public street right-of-way (excluding major county arterials), private street easement line or from any other property line shall be:

| | Dwelling Unit | Accessory Building |
|----------------|---------------|--------------------|
| Building Front | 40 feet | 40 feet |
| Building Sides | 25 feet | 10 feet |
| Building Rear | 25 feet | 10 feet |

b. Lot Area. The minimum lot area (net) shall be thirty thousand (30,000) square feet.

- c. <u>Building Height</u>. No buildings or structures within the Estate Residential Planning Areas shall exceed thirty-five (35) feet in height.
- 5. <u>Alternative Development Standards</u>
 - a. <u>Alternative Standards.</u> Alternative standards shall apply where clustered single family detached or attached dwelling units are built. No minimum lot size shall be required but the maximum density shall be one (1) dwelling unit per acre over the entire project area. For example, for a Planning Area containing one hundred (100) acres, if the maximum number of units of one hundred (100) dwelling units were clustered in an area of eight (8) acres, then the remaining ninety-two (92) acres would be reserved as private open space.
 - b. <u>Building Setbacks</u>. The minimum principal building or accessory building setback from any public street right-of-way or private street easement line, or any other property line shall be:

| | Dwelling Unit | Accessory Building |
|----------------|---------------|--------------------|
| Building Front | 30 feet | 30 feet |
| Building Sides | 15 feet | 15 feet |
| Building Rear | 15 feet | 15 feet |

c. <u>Building Height</u>. No buildings or structures within the Estate Residential Planning Areas shall exceed thirty-five (35) feet in height.

D. Single Family Planning Area

(Detached and Attached Single Family Dwelling Units)

- 1. <u>Intent</u> To provide for residential development for single family dwellings and associated uses.
- 2. <u>Uses Permitted by Right</u>- To those uses permitted by right in Article VI, Section A.2., add the following:
 - a. Patio or atrium dwelling units.
 - b. Clustered single family dwelling units.
 - c. Zero lot line dwelling units.
 - d. Single family attached dwelling units.
 - e. Any other uses consistent with the purposes of this section and compatible with the uses set forth herein may be allowed at the discretion of the Planning Director. Other uses not itemized or not reasonably similar to those listed shall not be allowed unless and until the use is approved by the County according to the procedures for "Uses Not Itemized" contained within the Douglas County Zoning Resolution, as hereafter amended.
- 3. <u>Uses Permitted by Special Review</u>- See Article VI, Section A.3

- 4. <u>Conventional Development Standards</u>
 - a. <u>Building Setbacks</u>: (Lots one (1) acre or larger)

The minimum principal building or accessory building setback from any public street right-of-way, (excluding state highways and major county arterials), private street easement, or from any other property line shall be:

| | Dwelling Unit | Accessory Building |
|----------------|----------------------------------|--------------------|
| Building Front | 30 feet (du) 25 feet (garage) | 30 feet |
| Building Sides | 25 feet | 10 feet |
| Building Rear | 20 feet | 10 feet |

b. Building Setback. (Lots smaller than one (1) acre)

The minimum principal setback for each single family detached dwelling unit or accessory building from any public street right-of-way (excluding state highways and major county arterials), private street easement, or from any other property line shall be:

| | Dwelling Unit | Accessory Building |
|----------------|---------------|--------------------|
| Building Front | 20 feet | 70 feet |
| Building Sides | 7.5 feet | 10 feet |
| Building Rear | 20 feet | 10 feet |

- c. <u>Building Setbacks</u> (SH 83 and Major County Arterials). Building Setbacks from the proposed right-of-way for SH83 and major county arterials shall be forty (40) feet.
- d. <u>Building Height</u>. No buildings or structures within the Single Family Planning Areas shall exceed thirty-five (35) feet in height.
- 5. <u>Alternative Development Standards</u>
 - a. <u>Alternative Standards</u>. Alternative development standards for zero (0) lot line dwelling units, patio or atrium dwelling units, clustered single family detached dwelling units and single family attached dwelling units, are provided below.
 - b. <u>Building Setbacks</u>. The minimum principal building or accessory building setback from any public street right-of-way, private street easement, or from any other property line shall be:

| | | Planning Area 39 only 20 th and 21 st Amendments |
|-------------------------------|-------------------------------------------------|------------------------------------------------------------------------------|
| Building front | 15 feet | 12 feet |
| Garage setback (front loaded) | | 22.5 feet |
| Building sides | 10 feet (one (1) side only for zero lot line or | 5 feet12.5 feet for street- |

| | attached dwelling unit) | side side setback on corner lot |
|---------------|-------------------------|------------------------------------|
| | | • 6.5 feet |
| | | • 5.2 feet when |
| Building rear | 10 feet | adjacent to open |
| | | space or landscape |
| | | easement |
| Highway 83 | 100 feet | 100 feet |

- c. <u>Building Height</u>. No building or structures within the Single Family Planning Areas shall exceed thirty-five (35) feet in height.
- d. Development within Planning Area 39 shall be in accordance with Article VI, Section P

E. Multi-Family Planning Area

- 1. <u>Intent</u>- To provide for residential development allowing for a variety of dwelling units including, but not limited to: townhomes, multi-family, single family detached or attached, zero (0) lot line, patio, atrium and clustered single family dwelling units.
- 2. Uses Permitted by Right
 - a. All uses permitted by right and special review as specified in within the Single Family Planning Area(s) including single family detached dwelling units, clustered single family dwelling units, zero (0) lot line dwelling units, patio and atrium dwelling units and single family attached dwelling units. Single Family Planning Area Conventional Development Standards shall apply where appropriate, Article VI, Section D.4.
 - b. Townhome dwelling units.
 - c. Multi-family dwelling units.
- 3. <u>Uses Permitted by Special Review</u>. All the uses stated in Article VI, Section A.3 are permitted. with the following exception:
 - a. Group Care facilities
- 4. Development Standards
 - a. <u>Density</u>. The maximum gross density for any particular Multi-Family Planning Area shall not exceed the following dwelling units per acre or as indicated on the PD Plan:

| | MF- "A" | MF- "B" | MF- "C" |
|-----------------------|---------|---------|---------|
| Maximum Gross Density | 8 | 10 | 20 |

b. <u>Building Setbacks</u>. The minimum principal or accessory building setback from any public street right-of-way, private street easement line, or from any other property line shall be:

| Building Front | 15 feet |
|----------------|---------|
| Building Sides | 10 feet |
| Building Rear | 10 feet |

- c. <u>Building Height</u>. No buildings or structures within the Multi-Family Planning Area shall exceed forty-five (45) feet. Within Planning Areas 4, 5, 7 and 8, the maximum building height shall not exceed thirty-five (35) feet.
- d. <u>Building Separation</u>. Where multi-family dwelling units (excluding townhomes) are directly adjacent to (not separated by a street) single family dwelling units, commercial or business park uses; the minimum building separation shall be fifty (50) feet. However, landscape and parking areas may be located within this fifty (50) feet but no closer than thirty (30) feet to single family residential.
- <u>Common Open Space.</u> A minimum of twenty (20) percent of each Multi-Family Planning Area shall be provided as common open space to be owned and maintained by a Homeowners Association or a metropolitan district. Of this twenty (20) percent, fifteen (15) percent shall be landscaped in accordance with the Douglas County Site Plan Review Criteria; the remaining five (5) percent may be unlandscaped.
- f. Buffer Requirements.
 - Unless previously provided, where multi-family dwelling units are located directly adjacent (not separated by a street) to single family dwelling units, commercial or business park uses, a twenty (20) foot wide landscaped buffer shall be provided. Such landscape design shall be controlled by the Douglas County Site Improvement Plan Review Criteria. Such buffer shall be considered a part of the fifteen (15) percent required landscaped open space.
 - ii. Where multi-family uses are located adjacent to SH83, a twenty (20) foot wide buffer shall be provided within the forty (40) foot building setback. The purpose of such buffer shall be to provide a visual relief to building lines which may be seen from the highway so as to break up a continuous view into these areas. However, "windows" into such areas may occur at intermittent points as appropriate along the frontage. Such buffer shall be designed in an undulating fashion to provide a varied setback for parking areas, rather than a straight, unbroken line. The buffer may contain a combination of natural and/or improved landscaping and berming and entryway features including entryway signs.

F. Additional Restrictions for Residential Development

- 1. <u>Intent</u>- To define conditions and restrictions, established by the previous Development Guide, which apply to specific geographic locations within the Pinery.
- 2. <u>Planning Areas West of State Highway 83</u> For all portions of planning Areas 1 and 12 exceeding twenty-five (25) percent slope, the following additional restrictions apply:
 - a. Site planning shall respect the relationship of the site to site topography, maintaining natural grade, drainage patterns, natural vegetation and ridgelines, wherever possible.

- b. The clustering of buildings may be utilized to provide the maximum amount of open space and natural vegetation and help to preserve scenic views, wherever possible.
- c. Cut and fill shall be minimized, wherever possible.
- d. Sketch and preliminary plans shall not be phased for Estate Residential planning Areas on the west side but shall include the entire acreage of the Planning Area (PA 1 or 12), at the time of submittal, so that each planning Area may be reviewed as a whole.
- e. No homes shall be sited on the crest of the bluffs.
- f. When clustering is not utilized, building envelopes will be delineated at the time of platting, so that the building envelope will be located in areas of slope of less than twenty-five (25) percent. The residences and accessory buildings must then be located within the building envelopes.
- 3. <u>Planning Areas East of State Highway 83-</u> Within five hundred (500) feet of previously platted Pinery Filings 6, 6A, 7 and 7A, the following additional restrictions shall apply:
 - a. Residential land uses shall be limited to single family detached dwelling units only.
 - b. Minimum lot size shall not be less than ten thousand five hundred (10,500) feet.
 - c. Building setbacks for each single family detached dwelling unit shall be:

| Building front | 25 feet |
|----------------|---------|
| Building Sides | 10 feet |
| Building Rear | 25 feet |

G. Recreation Facilities Planning Area

- 1. <u>Intent</u> To provide for public, quasi-public and/or private central recreational facilities.
- 2. <u>Uses Permitted by Right</u> The recreation facilities allowed include public recreational facilities, private recreational facilities and commercial recreational facilities. To those uses permitted in Article VI, Section A.2., add the following:
 - a. Equestrian Facilities including, but not limited to:
 - i. Indoor Area
 - ii. Commercial stables which may be leased or sold in condominium form to owners within the community or to the general public.
 - iii. Equestrian training facilities, including outdoor show rings, outdoor areas, jumps, paddocks, meeting rooms and education center.
 - iv. Accessory commercial operations including, but not limited restaurants, snack shops, concessions, club facilities, veterinarians, horse and equestrian equipment sales and rentals, and tack shops.

- v. Accessory structures related to equestrian facility storage and maintenance.
- vi. Parking areas necessary to accommodate equestrian events.
- vii. Auxiliary uses of the facilities for non-equestrian activities shall also be permitted.
- b. Swim and/or tennis facilities including, but not limited to, the following:
 - i. Indoor and/or outdoor swimming pools.
 - ii. Indoor and/or outdoor tennis courts.
 - iii. Accessory structures related to the swim and/or tennis facilities.
 - iv. Accessory commercial operations including, but not limited to, restaurants, snack shops, club facilities, pro shops and equipment rental.
- c. Health club facilities.
- d. Caretakers or operators residence.
- 3. <u>Uses Permitted by Special Review</u>- To those uses permitted in Article VI, Section A.3., add the following:
 - a. Helicopter landing pad.
- 4. <u>Development Standards</u>
 - a. General
 - i. Building Setback From Street. The minimum principal building or accessory building setback from any public street right-of-way shall be forty (40) feet.
 - ii. Building Height. No buildings or structures within the Equestrian Facilities Planning Area shall exceed forty-five (45) feet in height.
 - b. Special Equestrian Facility Standards
 - The main equestrian center building shall be set back three hundred (300) feet from the property lines. All accessory buildings and parking lots shall be set back one hundred (100) feet from the property lines. Fences, paddocks, roads, ponds, landscaping and other non-structural uses shall be permitted within the setbacks.
 - ii. A landscaped buffer, an average of seventy-five (75) feet wide, with variable width but not less than thirty (30) feet wide, shall be provided along the west property line of Planning Area 62. Storm drainage facilities may be included within the buffer.
 - iii. The outdoor arenas shall only be used for public shows or public events between the hours of 5:00 a.m. and 11:00 p.m., local time.

- iv. Lights for the outdoor arenas must not illuminate residential areas beyond the property boundaries. Lights for the outdoor arenas, except security lights, shall be extinguished between the hours of 11:00 p.m. and 5:00 a.m., local time.
- v. Manure collection and storage areas shall be set back at least one hundred (100) feet from the property line.
- vi. Manure shall be removed from the site at least two (2) times per month.
- vii. Horses will not be kept permanently in pens or paddocks outside.
- viii. Fly control measures will be used.
- ix. Prior to construction, a site plan must be approved for all site improvements and structures.

H. Convenience Commercial Planning Area

- Intent To provide for a limited range of retail goods and services, business and professional services which support residential uses, complimentary public community services and facilities.
- 2. Uses Permitted by Right
 - Commercial retail including, but not limited to: convenience food marts with gas pumps¹, gasoline service stations², car washes and other car care facilities, dry cleaners and Laundromats, beauty salons, drug stores, liquor stores (with drive-up facilities), hardware stores, restaurants and fast-food restaurants with drive-up windows.
 - b. Commercial service including, but not limited to: printing and publishing offices, office supply stores, banks with drive-up windows and satellite bank facilities, postal satellite facilities, veterinary clinics (without outdoor kennels) and emergency care clinics.
 - c. Commercial recreational
 - d. Professional offices
 - e. Attached or detached parking structures or garages.
 - f. Commonly associated accessory uses incidental to principal use or building and located on the same site as the principal use or building including, but not limited to: storage building, heating and ventilating, air conditioning structure and similar uses.
 - g. Private and/or common open space. Common open space development standards shall apply, Article VI, Section L.

¹ see special application, Article VI, Section H.3(d)

² see special application, Article VI, Section H.3(d)

- h. Private clubs, private parks and recreational uses including, but not limited to: country clubs, golf courses, tennis courts, swimming pools and jogging, biking and hiking trails. Parks development standards shall apply, Article VI, Section L.
- i. Bus stops.
- j. Parks, playgrounds and other recreational facilities. Parks standards Article VI, Section L.
- k. Buildings, garages and utility stations related to emergency services such as ambulance, fire, police and rescue.
- I. Nursery schools and day/child care centers.
- m. Churches, church schools and synagogues.
- n. Park-n-ride facilities.
- o. Neighborhood public service, health and education facilities, such as community centers, libraries and museums.
- p. Any other use consistent with the purposes of this section and compatible with the uses set forth herein may be allowed at the discretion of the Planning Director. Other uses not itemized or not reasonably similar to those listed shall not be allowed unless and until the use is approved by the County according to the procedures for "Uses Not Itemized" contained within the Douglas County Zoning Resolution, as hereafter amended.

3. Development Standards

- a. <u>Building Setback</u>: Street. The minimum principal and accessory building setback from any public street right-of-way line shall be thirty (30) feet, excluding state highways and major county arterials. Building setbacks from the proposed right-of-way of SH83 and major county arterials shall be forty (40) feet.
- b. <u>Building Height</u>. No buildings or structures within the Convenience Commercial Planning Area shall exceed thirty-five (35) feet in height.
- c. <u>Common Open Space</u>. A minimum of fifteen (15) percent of the Convenience Commercial Planning Area shall be provided as landscaped open space to be maintained by a property owner's association, property owner or metropolitan district.
- d. <u>Special Application-Site Design Criteria</u>. Gas Pumps and Gasoline Stations.
 - i. Minimum setback of twenty (20) feet for gasoline pumps from the adjacent right-of-way.
 - ii. Minimum landscape strip adjacent to street ten (10) feet.

e. <u>Buffer Requirements.</u> Unless previously provided, where convenience commercial uses are located directly adjacent to (not separated by a street) to single family or multi family dwelling units, a twenty (20) foot wide landscaped buffer shall be provided. Such landscape design shall be controlled by the Douglas County Site Improvement Plan Review Criteria. Such buffer shall be considered a part of the fifteen (15) percent required landscaped open space.

I. Commercial Planning Area

- 1. <u>Intent</u> To provide for a broad range of business, professional and commercial uses.
- 2. <u>Uses Permitted by Right</u>
 - a. Commercial retail.
 - b. Commercial service.
 - c. Commercial recreational.
 - d. All those uses permitted by right within the Multi-Family Planning Area. Multi-Family Planning Area Development Standards shall apply, Article VI, Section E.
 - e. All those uses permitted by right within the Convenience Commercial Planning Areas. Convenience Commercial Planning Area Development Standards shall apply, Article VI, Section H.
 - f. Professional offices, including a sales information center.
 - g. Service industries.
 - h. Private clubs, private parks and recreational uses including, but not limited to: country clubs, golf courses, tennis courts, swimming pool, and jogging, biking and hiking trails. Parks Development Standards shall apply, Article VI, Section L.
 - i. Parks, playgrounds and other recreational uses. Parks Development Standards shall apply, Article VI, Section L.
 - j. Bus Stops.
 - k. Private and/or common open space. Common Open Space Development Standards shall apply, Article VI, Section L.
 - I. Commonly associated accessory uses incidental to principal use or building and locate on the same site as the principal use or building including, but not limited to: storage buildings, heating and ventilating, air conditioning and similar uses.
 - m. Attached or detached parking structures or garages.
 - n. Land application of wastewater effluent.

- o. Mini- warehouses, no outside storage of materials or storage of toxic or flammable items shall be permitted.
- p. Buildings, garages and utility stations related to emergency services such as ambulance, fire, police and rescue.
- q. Neighborhood public service, health and education facilities such as community centers, libraries and museums.
- r. Any other use consistent with the purposes of this section and compatible with the uses set forth herein may be allowed at the discretion of the Planning Director. Other uses not itemized or not reasonably similar to those listed shall not be allowed unless and until the use is approved by the County according to the procedures for "Uses Not Itemized" contained within the Douglas County Zoning Resolution, as hereafter amended.
- s. RTD Park-n-Ride facilities.

3. Uses Permitted By Special Review

- a. Churches, church schools and synagogues.
- b. Nursery Schools and day/child care centers.
- c. Office and repair facilities for public utilities. All repair facilities shall be enclosed and storage yards shall be adequately screened.

4. Development Standards

- a. <u>Building Setback</u>: Street. The minimum principal and accessory building setback from any public street right-of-way line shall be thirty (30) feet. The minimum principal and accessory building setback from the proposed right-of-way for State Highway 83 and major county arterials shall be forty (40) feet.
- b. <u>Building Height</u>. No buildings or structures within the Commercial Planning Area shall exceed forty-five (45) feet in height.
- <u>Building Separation</u>. Where commercial uses are directly adjacent (not separated by a street) to single or multi-family dwelling units, the minimum building separation shall be fifty (50) feet. However, landscaped and parking areas may be located within this fifty (50) feet.
- d. <u>Common Open Space</u>. A minimum of fifteen (15) percent of each Commercial Planning Area shall be provided as landscaped open space to be maintained by a property owner's association, property owner or metropolitan district.
- e. <u>Multi-family Uses</u>. Multi-family uses as permitted by right within the Commercial Planning Area shall be developed under the control and standards provided in the Multi-Family Planning Area. When developed for multi-family uses, the maximum gross

density shall not exceed twenty (20) dwelling units per acre. The maximum number of multi-family dwelling units permitted within all of the Commercial Planning Areas combined shall be six hundred (600). These dwelling units shall be obtained through a transfer of units from any Residential Planning Area (s). However, the total number of dwelling units for The Pinery, four thousand three hundred and eighty three (4,383), shall not be exceeded by this transfer.

- f. Buffer Requirements.
 - Unless previously provided, where commercial uses are located directly adjacent (not separated by a street) to single family or multi-family dwelling units, a twenty (20) foot wide landscaped buffer shall be provided. Such landscape design shall be controlled by the Douglas County Site Plan Review Criteria. Such buffer shall be considered a part of the fifteen (15) percent required landscaped open space.
 - ii. Where commercial uses are located adjacent to SH83, a twenty (20) foot wide buffer shall be provided within the forty (40) foot building setback. The purpose of such buffer shall be to provide a visual relief to building lines which may be seen from the highway so as to break up a continuous view into these areas. However, "windows" into such areas may occur at intermittent points as appropriate along the frontage. Such buffer shall be designed in an undulating fashion to provide a varied setback for parking areas, rather than a straight, unbroken line. The buffer may contain a combination of natural and/or improved landscaping and berming and entryway features including entryway signs.
- g. <u>Commercial Uses Adjacent to Cherry Creek</u>. Potential businesses locating in proximity to Cherry Creek shall incorporate this natural amenity into the site design. Such businesses as restaurants, other services, office and/or commercial uses are encouraged to provide open space and landscaped areas which relate to the riverfront and are encouraged to orient parking, storage and mechanical equipment away from the Creek. The County shall consider such site design elements when reviewing site plans for this area.

J. Business Park Planning Area

- Intent To provide for a broad range of uses to accommodate businesses and industries primarily engaged in research, development and testing, compatible light general manufacturing, service industries, warehousing and construction, and activities relating thereto.
- 2. <u>Uses Permitted by Right</u>
 - a. Light industrial facilities including light manufacturing, processing or assembling of products in laboratories, except those involved in any hazardous process or that emit noxious noise, vapor, refuse, smoke, lights, vibrations, dust, fumes or odors. This would include sale at retail or wholesale and storage of such products, manufactured, processed or assembled on the premises.
 - b. Professional offices.

- c. Commercial service.
- d. Service industries.
- e. Warehousing and Distribution Facilities. These are to be defined as buildings, the primary function of which is the storage and distribution of goods and wares. Warehouse/distribution facilities are to be complimentary to the research and development and light industrial uses. These facilities may also have a sales and/or office component.

Heavy commercial/general industrial type warehouse and distribution facilities shall be prohibited. Free-standing warehouses or transfer stations for freight shall also be prohibited.

- f. <u>Research and Development Facilities</u>. These uses are to be defined as a land use or activity which is intended to serve the high technology and telecommunications industry. This is not intended to support heavy manufacturing.
- g. <u>Laboratories.</u> A land use or structure devoted to the experimental study or science of testing and analysis of chemicals, drugs, minerals or medical, dental or optical related analytical or diagnostic services for the fields of medicine, dentistry or optometry. Laboratories for electronics and other high technology testing and analysis are also included.
- h. <u>Office/Showrooms</u>. These uses are to be defined as a land use or structure which combines at least two (2) of the following: off ice display, inventory and showroom, wholesale or retail sales and services generally oriented to the needs of the business community, and storage functions where the storage function is accessory to the primary operation. Showrooms and sales functions shall be permitted only in conjunction with other office, research and development, and light industrial uses permitted herein. The sales function must be ancillary use to such other primary use. Office/showroom facilities are typically designed for multiple tenant occupancy where each tenant has only light trucking and loading requirements. These structures typically have an office/sales/showroom area in the front and a storage of inventory and loading docks in the rear.
- i. Public, private, and commercial recreational facilities.
- j. Attached or detached parking structures or garages.
- k. Private clubs, private parks and recreational uses including, but not limited to, country clubs, athletic clubs, golf courses, tennis courts, swimming pools, and jogging, biking and hiking trails.
- I. Parks, playgrounds and other recreational uses. Parks Standards shall apply, Article VI, Section L.
- m. Bus stops.

- n. Private and/or common open space. Common Open Space Development Standards shall apply Article VI, Section L.
- o. Common associated accessory uses incidental to principal use or building and located on the same site as the principal use or building including, but not limited to: storage buildings, heating and ventilating, air conditioning and similar uses.
- p. Within Planning Area 39 only, all uses by right within the multi-family planning areas except multi-family dwelling units as described by Article VI-E(2)(c). Multi-Family Development Standards shall apply, Article VI, Section E.
- q. All uses permitted in the Town Center Planning Area, Town Center Planning Area standards shall apply for all lots located in PA 41 fronting Collector Road A.
- r. Recreational vehicle/storage (outdoors) within Planning Area 42 and 43 and the northernmost 260 feet of Planning Area 38 only.
- s. Motor vehicle/automotive repair and services.
- t. Buildings, garages, utility stations related to emergency services such as ambulance, fire, police and rescue.
- u. Neighborhood public service, health and education facilities such as community centers, libraries and museums.
- v. Churches, church schools and synagogues.
- w. Temporary concrete, asphalt or mortar batching plants permitted only during the time period of road construction at The Pinery and only for use within The Pinery. Roads serving the facilities must be adequate to accommodate the projected loads from the concrete, asphalt or mortar batching plant. Emission control regulations shall be met. Such facilities shall only be located within the Planning Areas 42 and 43 of the adopted PD Plan.
- x. Park and Ride facilities for Regional Transportation District.
- y. Child care centers, day care centers and preschools permitted in PA 38 only.
- z. Water treatment facilities (within PA 38 only)
- aa. Assisted living facilities for elderly car in an institutional, non-residential setting (Planning Area 38 only, must meet 1,000-foot setback to wastewater treatment plant).
- bb. Mini warehouse (mini storage/self storage) within PA 42 and 43 only.
- cc. Equipment rental (small equipment)
- dd. Hospital/ Urgent Care
- ee. Event center

- ff. Greenhouse/Plant Nursery-wholesale/retail
- gg. Restaurant/Fast Food (with or without a drive-thru)
- hh. Any other uses consistent with the purposes of this section and reasonably similar to the uses set forth herein may be allowed at the discretion of the Planning Director. Other uses not itemized or not reasonably similar to those listed shall be allowed unless and until the use is approved by the County according to the procedures for "Uses Not Itemized" contained within the Douglas County Zoning Resolution, as hereafter amended.

3. Uses Permitted by Special Review

- a. Office and repair facilities for public utilities. All repair facilities shall be enclosed and storage yards shall be screened.
- b. Sale at wholesale and storage of the commodity, expect live animals, commercial explosives or above-ground bulk storage of flammable liquids or gases, unless and only to the extent that storage of such liquids or gases are not necessary for energy or heating devices to serve the uses in the project or lot.
- c. Construction industries and those relating thereto including, but not limited to general contractors, engineering contractors, specialty contractors, and temporary contractors' storage yards. Construction industries shall not exceed thirty percent (30%) of the land area ("platted lots") within the Business Park Area uses and appropriate roads shall be designed to accommodate those loads. This provision shall not apply to temporary construction during site development.

4. Development Standards

- a. <u>Building Setback</u>: The minimum principal and accessory building setback from any public street right-of-way shall be twenty (20) feet. Setbacks to Collector A and Collector B shall be a minimum of ten (10) feet as measured from the right-of-way. The minimum principal and accessory building setback from the proposed right-of-way for State Highway 83 and major county arterials shall be forty (40) feet. The minimum principal and accessory building setback from dedicated open space shall be twenty (20) feet.
- b. <u>Building setback</u> to lot line other than street right-of-way, within the same planning are, shall be zero (0) feet.
- c. <u>Building Height</u>. No building or structures within the Commercial Planning Area shall exceed forty-five (45) feet in height, unless for the purpose of indoor tennis complexes, sports stadiums, indoor/outdoor sports fields/courts and gymnasiums.
- d. <u>Common Open Space</u>. A minimum of fifteen (15) percent of each lot shall be provided as landscaped open space.
- e. <u>Multi-Family Uses</u>. Multi-family uses are permitted by right within the Business Park Planning Area shall be developed under the control and standards provided in the Multi-

Family Planning Area. When developed for multi-family uses, the maximum gross density shall not exceed twenty (20) dwelling units per acre. The maximum number of multi-family dwelling units permitted within all of the Business Park Planning Areas combined shall be six hundred (600). These dwelling units shall be obtained through a transfer of units from any Residential Planning Area(s).

- f. <u>Buffer Requirements.</u> Unless previously y provided, where commercial uses are located directly adjacent (not separated by a street) to single family or multi-family dwelling units, a twenty (20) foot wide landscaped buffer shall be provided. Such landscape design shall be controlled by the Douglas County Site Review Criteria. Such buffer shall be considered a part of the fifteen (15) percent required landscaped open space.
- g. <u>Commercial Uses Adjacent to Cherry Creek</u>. Potential businesses locating in proximity to Cherry Creek shall incorporate this natural amenity into the site design. Such businesses as restaurants, encouraged to provide open space and landscaped areas which relate to the riverfront and are encouraged to orient parking, storage and mechanical equipment design elements when reviewing site plans for this area.
- h. <u>Outdoor Storage</u>. Outdoor storage shall be controlled by enclosure and concealment with a solid fence (one completely preventing view of at least six (6) feet in height). Such fences shall be wood or masonry construction expect that within Planning Area 38, upon provision of adequate landscaping, as determined by the Douglas County Planning Director, vinyl clad woven wire (chain link) with windscreen fabric may be used to screen area from public view. Additionally, within Planning Area 38, in outdoor storage areas which are not visible from public areas, or upon provision of adequate landscaping, as determined by the Douglas County Planning Director, the use of woven wire (chain link) fences is permitted. The screen fences must be coordinated with landscaping; storage shall not be allowed in a required front setback of required landscaped area.

Outside storage is permitted as an accessory use for used permitted by right and is also controlled by Article VII, Section E.

i. Planning Areas 42 and 43 may require grading that disturbs large portions of those properties. Any open space areas within these Planning Areas will be returned to a naturalized landscape after grading and construction operations are completed, as appropriate.

K. Community Service Planning Area

- 1. <u>Intent</u>- To provide for a full range of community support facilities.
- 2. Uses Permitted by Right
 - a. Private recreational and parks uses, clubs, common recreational facilities including, but not limited to: tennis courts, swimming pools, and jogging, hiking and riding trails, and club support facilities such as restaurants and tennis shops. Parks Development Standards shall apply, Article VI, Section L.

- b. Parks, playgrounds and recreation areas and facilities. Parks Development Standards shall apply, Article VI, Section L.
- c. Private and/or common open space. Common Open Space Development Standards shall apply, Article VI, Section L.
- d. Land application of wastewater effluent, except for active recreation areas in designated parks.
- e. Common associated accessory uses incidental to principal use or building and located on the same site as the principal use or building including, but not limited to storage sheds similar uses.
- f. Neighborhood public service, health and education facilities such as community centers, libraries and museums. Schools and administrative facilities for elementary and secondary education.
- g. Nursery schools and day/child care centers.
- h. Public and quasi-public buildings and structures including but not limited to, police stations, fire stations and emergency care facilities.
- i. Any other uses consistent with the purposes of this section and compatible with the uses set forth herein may be allowed at the discretion of the Planning Director. Other uses not itemized or not reasonably similar to those listed shall not be allowed unless and until the use is approved by the County according to the procedures for "Uses Not Itemized" contained within the Douglas County Zoning Resolution, as hereafter amended.

3. Uses Permitted by Special Review

- a. Land application of wastewater effluent, approved through all appropriate governmental agencies, within active recreation areas in designated parks.
- 4. Development Standards
 - a. <u>Building Setback: Street</u>. The minimum building setback from any public street right-ofway line shall be:

| Building Front | 30 feet |
|----------------|---------|
| Building Sides | 30 feet |
| Building Rear | 30 feet |

- b. <u>Building Height</u>. No buildings or structures within the Community Center Planning Area shall exceed thirty-five (35) feet in height.
- c. <u>Land Application</u>. Land application of wastewater effluent shall be conducted according to the applicable requirements, standards and regulations adopted by the Sanitation District serving The Pinery, Douglas County and the State of Colorado.

d. <u>Common Open Space</u>. A minimum of fifteen (15) percent of the Community Center Planning Area shall be provided as landscaped open space, to be maintained by the property owners or a metropolitan district.

L. Parks and Open Space Planning Zone

- 1. <u>Intent-</u>To provide for public and private park and open space uses which complement residential development.
- 2. Delineation of Parks and Open Space
 - a. Configuration. Sites for park and open space use shall be located within The Pinery West in the general amounts and locations delineated on the Third Major Amendment to the PD Plan (1989). Precise configuration of individual park sites shall be shown on final plats of adjacent residential developments. Such parks may occur within Planning Areas or Planning Zones.
 - b. Qualifications. All parks and open space shall conform to the following provisions:
 - i. Be intended for passive and/or active recreation uses.
 - ii. Be left in its natural unaltered state, re-established to its natural state, or landscaped and maintained, creating an environment appropriate for recreation.
 - iii. Be accessible and usable to the residents when not inconsistent with public safety objectives.
 - iv. Areas which qualify as open space include, but are not limited to:
 - a) Walkways, pedestrian paths, equestrian trails, bicycle paths, open plazas and malls, concourses, separate yards, terraces, natural drainage ways, open space buffers, playgrounds, improved rooftops and similar structures designed specifically for active and passive recreational uses and which are not designated to be used by motor vehicles, except for emergency and service purposes.
 - b) Areas used for design purposes, such as planted or landscaped areas, flowerbeds and planters including landscape areas within parking lots and landscaped medians.
 - c) Aquatic areas, ponds and lakes.
 - d) Stormwater detention or retention areas.
 - e) Areas specifically designated as parks, tot-lots or playgrounds.
 - f) Buffer areas
 - c. Exclusions. Open space areas do not include:

- i. Unused or left over portions of property which are specifically used for storage or outdoor areas which have been developed for use as a storage area.
- ii. Motor vehicle uses such as parking lots, open-air showrooms, roads or service areas at, above or below ground level. However, landscaping over underground parking and landscaped areas within parking lots will be included.

3. Uses Permitted by Right

- a. Parks, playgrounds and other recreational uses
- b. Passive Recreational uses
- c. Active recreational uses including, but not limited to, the following facilities: baseball diamonds, softball diamonds, golf courses (including land application of wastewater effluent on the golf course), soccer fields, tennis courts, volleyball courts, basketball courts, swimming pools, play apparatus, picnic areas. Recreation centers, and jogging, hiking, bicycling or equestrian trails.
- d. Land application of wastewater effluent is permitted within parks and open space areas not designated for active recreation.
- e. Common associated accessory uses incidental to principal use or building and located on the same site as the principal use or building, including storage shed and similar uses.
- f. Water wells.
- g. Water storage ponds.
- h. Any other uses consistent with the purposes of this section and reasonably similar to the uses set forth herein may be allowed at the discretion of the Planning Director. Other uses not itemized or not reasonably similar to those listed shall not be allowed unless and until the use is approved by the County according to the procedures for "Uses Not Itemized" contained within the Douglas County Zoning Resolution as hereafter amended.
- i. Stadiums for athletic events
- 4. Uses Permitted by Special Review
 - a. Neighborhood public service, health and education facilities, including but not limited to, libraries, museums, community centers and performance centers.
 - b. Public and quasi-public buildings and structures including, but not limited to, police stations, fire stations and emergency care facilities.
 - c. Land application of wastewater effluent within active recreation areas in designated parks.

- d. Country clubs.
- 5. <u>Trails</u>
 - a. Regional Trails. The Pinery shall permit Douglas County to construct and maintain regional trails along Bayou Gulch, McMurdo Gulch and Cherry Creek, in accordance with the current (1989) County Regional Trail Master Plan, and as shown on the PD Plan. These trails shall be available for public use.
 - b. Local Trails. All other trails, including those devoted to jogging, riding, hiking and/or bicycle use shall be local and shall be owned, operated and controlled by the Pinery Commercial Metropolitan District 1 or 2.
- 6. Access to Park and Open Space Areas

Douglas County will be provided with easements within parks and open space areas in order to construct and maintain drainage improvements and regional trails. All park sites shall be available for public use.

- 7. Development Standards
 - a. Building Setback: Street. The minimum principal building or accessory building setback from any public street right-of-way, private street easement line, or from any other property line shall be:

| Building Front | 25 feet |
|----------------|---------|
| Building Sides | 15 feet |
| Building Rear | 25 feet |

- b. Building setbacks from State Highway 83 shall be forty (40) feet.
- c. The preceding setback requirements shall not be applicable to signs, walls and other landscape features within the landscape entryways. Sign setback requirements and corner vision requirements shall control, Article VII, Section B.
- d. Building Height. No buildings or structures shall exceed forty-five (45) feet in height, except for indoor tennis complexes and gymnasiums.
- e. Land Application. Land application of wastewater effluent shall be conducted according to the applicable requirements, standards and regulations adopted by the Sanitation District serving The Pinery, Douglas County and the State of Colorado.
- f. Planning Area OS-H1 may require grading that disturbs large portions of the property. Any open space areas within this Planning Area will be returned to a naturalized landscape after grading and construction operations are completed, as appropriate.

M. Entryway Open Space Planning Area

- 1. <u>Intent</u>-To provide open space uses.
- 2. <u>Uses Permitted by Right</u>
 - a. Passive or active recreational uses.
 - b. Jogging, riding, hiking and/or bicycle trails including equestrian trails.
 - c. Commonly associated entryway features including, but not limited to, ornamental monuments, fountains, walls, fences, signs and landscape materials.
 - d. Active recreation uses including, but not limited to: baseball diamonds, softball diamonds, soccer fields, tennis courts, volleyball courts, basketball courts, swimming pools, play apparatus, equestrian pastures and facilities picnic areas. Parks development standards shall apply, Article VI, Section L.
 - e. Land application of wastewater effluent, except for active recreation uses in designated parks.
 - f. Any other uses consistent with the purposes of this section and compatible with the uses set forth herein may be allowed at the discretion of the Planning Director. Other uses not itemized or not reasonably similar to those listed shall not be allowed unless and until the use is approved by the County according to the procedures for "Uses Not Itemized" contained within the Douglas County Zoning Resolution, as hereafter amended.
- 3. Uses Permitted by Special Review
 - a. Land application of wastewater effluent within active recreation areas in designated parks.
- 4. Development Standards
 - a. <u>Building Setback: Street.</u> The minimum building setback from any public street right-ofway line (excluding SH83 and major county arterials) shall be:

| Building Front | 25 feet |
|----------------|---------|
| Building Sides | 15 feet |
| Building Rear | 25 feet |

This setback requirement shall not be applicable to signs, walls and other landscape features within the landscape entryway parcels. Sign setback requirements and corner vision requirement shall control.

- b. Building setbacks from SH83 shall be forty (40) feet.
- c. Building setbacks from major county arterials shall be thirty (30) feet.

- d. <u>Building Height</u>. No buildings or structures shall exceed thirty-five (35) in height.
- e. <u>Land Application</u>. Land application of wastewater effluent shall be conducted according to the applicable requirements, standards and regulations adopted by the Sanitation District serving The Pinery, Douglas County and the State of Colorado.
- f. <u>Sales Information Center</u>. Within Planning Area 34, a sales information center shall be a use permitted by right.

N. Town Center Area

- 1. <u>Intent</u>- To provide a unique and vibrant pedestrian friendly shopping and cultural experience for a broad range of retail, professional and commercial uses. Building architecture, landscaping, plaza areas, pedestrian pathways and boundaries shall collectively establish a sense of retail community and human scale. The Town Center shall include PA 40.
- 2. Uses Permitted by Right
 - a. Commercial Retail (excluding automobile repair).
 - b. Commercial Services.
 - c. Commercial dining.
 - d. Commercial theater and entertainment uses including but not limited to movie theatres, and dining movie theatres.
 - e. Residential development above or adjacent to retail development.
 - f. Professional Offices.
 - g. Parks, playgrounds and other recreational uses. Parks Development Standards shall apply, Article VI, Section L.
 - h. Bus stops.
 - i. Private and/or common open space. Common Open Space Development Standards shall apply, Article VI, Section L.
 - j. Commonly associated accessory uses incidental to principal use of building and located on the same site as the principal use of building including, but not limited to: storage buildings, heating and ventilating, air conditioning and similar uses.
 - k. Attached or detached parking structures or garages.
 - I. Neighborhood public service, health and education facilities including, but not limited to community centers, libraries and museums.
 - m. A Douglas County Sheriff's substation.

- n. Childcare center, day care centers, and preschools
- o. Event center
- p. Any other use consistent with the purposes and intent of this section and compatible with the uses set forth herein may be allowed at the discretion of the Planning Director. Other uses not itemized or not reasonably similar to those listed shall not be allowed unless and until this use is approved by the County according to the procedures for "Uses Not Itemized" contained within the Douglas County Zoning Resolution, as hereafter amended.
- 3. Uses Permitted by Special Review
 - a. Churches, church schools and synagogues.
 - b. Buildings, garages and utility stations related to emergency services such as ambulance, fire, police and rescue.
- 4. Development Standards
 - a. <u>Building Setbacks from Roads</u>. The minimum principal and accessory building setback from any public road right-of-way line shall be twenty (20) feet. Setbacks to road rightof-way may be reduced to a minimum of ten (10) feet as measure at the right-of-way. The minimum principal and accessory building setback from the State Highway 83 and major County arterials shall be forty (40) feet.
 - b. <u>Building Setbacks from Open Space</u>. The minimum principal and accessory building setback from dedicated open space shall be twenty (20) feet.
 - c. <u>Building Setbacks to Lot Lines</u>. The minimum principal and accessory building setback from lot lines other than street right-of-way, within the Town Center shall be zero feet (0') except for standalone pad sites. The minimum principal and accessory building setback from lot lines other than street right-of-way, for pad sites within the Town Center area (PA 40) shall be five feet (5').
 - d. <u>Building Height</u>. No buildings or structures with the Town Center Area shall exceed forty-five (45) feet in height.
 - e. <u>Open Space</u>. A minimum of fifteen (15) percent of each Town Center Planning Area shall be provided as landscaped open space.
 - f. <u>Buffer Requirements.</u> Unless previously provided, where commercial uses are directly adjacent (not separated by a street) to single family or multi-family dwelling units (measured horizontally), a twenty (20) foot wide landscaped buffer shall be provided. Such buffer shall be considered part of the fifteen (15) percent required landscaped open space.

O. Uplands Commercial Planning Zone – removed with 28th Amendment

P. Design Guidelines

Article VI - Section P

Pinery Village Design Guidelines

Forestar Real Estate Group USA Douglas County May 2008

TABLE OF CONTENTS

ν.

.

| IntroductionP- | -4 |
|------------------------------------------------------------------------------------------------------------------------------------------|------------|
| Pinery Village VisionP. | -7 |
| ConceptP. | -7 |
| CirculationP. | -8 |
| Shaping and SpaceP. | -8 |
| MonumentationP | |
| StreetscapeP | -10 |
| Sub District Design GuidelinesP. | -12 |
| Town Center Design GuidelinesP Residential Design GuidelinesP Business Service Design GuidelinesP Open Space Design GuidelinesP | 25 2-26 |
| Architectural/Materials Character ExamplesP | ·-30 |

,

.

,

LIST OF FIGURES

| Figure 1 – Pinery Village Town Center Concept | P-7 |
|------------------------------------------------------------|--------------|
| Figure 2 – Primary Monument Character | P-9 |
| Figure 3 – Secondary Monument Character | P-9 |
| Figure 4 – Bench/ Fixture Character | P-10 |
| Figure 5 – Waste Receptacle/Fixture Character | P-11 |
| Figure 5 – waste Receptation Intuite Character | P-11 |
| Figure 6 – Stone Setts Paving Material Character | P_12 |
| Figure 7 – Roman Brick Pattern Paving Material Character | D 16 |
| Figure 8 - Landscape Screening Elevation Concept | יו-ד 17 ת |
| Figure 9 – Plan View Entry Landscape Concept | P-17 |
| Figure 10 – Thematic Entryway Fence Character | P-1/ |
| Figure 11 – Open Rail Fence Concept | P-18 |
| Figure 12 – Open Top Fence Character | P-18 |
| Figure 13 – Privacy Fence Concept | P-18 |
| Figure 14 – Town Center Commercial Plaza Character | P-19 |
| Figure 15 Pedestrian Lighting Character Sketch | P-20 |
| Figure 17 – Water Storage Pond Elevation and Cross Section | P-29 |
| Figure 17 - Water Storage rond Elevation and Cross Section | |
| Figure 18 A-D Architectural Materials/ Character Examples | 1-50 |
| | |

•

Ł

INTRODUCTION

Purpose of the Guidelines

These guidelines are a part of the **Pinery PD 19**th **Amendment** including Planning Areas 38, 39, 40-A, 40-B, 41, 42, 43, 44 and H. The design is intended to create a sense of community and identify a style reflective of "Colorado Craftsman"; a contemporary interpretation of an historic architectural character, common in the region. The site design emphasizes a pleasant street scene and community interaction by means of connective pedestrian walkways linking the various Village Districts with the Cherry Creek Open Space and existing communities in the area.

Project Setting

Pinery Village consists of 317 acres located in the west portion of The Pinery Planned Development in Douglas County Colorado, just south of the Town of Parker. The project is bounded by Parker Road (Highway 83) on the east and Cherry Creek Open Space on the west. The project is located at the primary entrance into the Pinery Community and has a daily traffic count along Parker Road in excess of 40,000 cars per day. This prominent location provides the opportunity for Pinery Village to serve as the commercial and social gathering center for the Communities along the south Parker Road Corridor. Drawing from the scale and texture found in existing and historic Front Range townscapes, the development team has created a user friendly village concept providing a plaza, or pedestrianized street design scheme, eating establishments, offices, retail stores and small shops. The resulting site plan clusters parking around the streetscape, breaking down the traditional "sea of parking" experience found in other Front Range Projects.

South Parker Road Community Corridor

The local residential communities that exist in the retail trade area along the S. Parker Road corridor, generally within a five-mile radius of Pinery Village, are referred to in this document as **The South Parker Road Community Corridor (Community Corridor).** The Community Corridor generally includes the Pinery, The Timbers, Pradera, Cobblestone Ranch, Franktown area communities.

Pinery Village Districts

Pinery Village is proposed to consist of five distinct Use Districts described as follows:

 <u>The Town Center District (Pas 40-A and 40-B)</u> – Located at the intersection of Parker Road and S. Pinery Parkway and consisting of approximately thirty acres. The Town Center is envisioned to be a vibrant, pedestrian friendly, clearly defined retail district for the Community Corridor. Incorporating public park plaza areas or pedestrianized street design scheme, and linked to the surrounding community and Cherry Creek Open Space by a pedestrian trail network, it is intended to be the social and civic heart for the Community Corridor that evokes a sense of place.

- The Business Park District (PAs 38, 41, 42 and 43) Located adjacent to existing industrial zoned uses and serving as a transitional buffer to the balance of the Project, the Business Park District consists of approximately ninety-four (94) acres. The Business Park District is envisioned to provide a commercial environment whereby more intense business, industrial and commercial services, can be developed providing much needed services in convenient proximity to the Community Corridor.
- 3. <u>The Residential District (PA 39)</u> Located across Parker Road from the Pinery Country Club and Clubhouse and adjacent to Cherry Creek Open Space, this district consists of approximately 22 acres. Linked to the Pinery Country Club and Cherry Creek Open Space by the Founder Draw Trail, it is envisioned to provide a well-designed single-family detached patio home product for the Parker Road community corridor empty nesters. The gated community is designed to provide a carefree lifestyle product featuring main floor master bedrooms and homeowner association maintained yards and exteriors.
- 4. <u>The Open Space District (PA-H)</u> Located primarily on the western boundary of this project along the Cherry Creek Open Space and in the northeast section of the site, this district consists of approximately 153 acres. The Open Space District provides unique opportunities to enhance recreational activities for the community corridor residents. The project's Open Space District, coupled with the adjacent 160 acres of Hungry Horse Open Space will provide over 300 acres of contiguous, pristine open space for the community corridor. An extensive trail system throughout the development and the open space coupled with sidewalks along the public streets will connect homes and commercial development to the existing Cherry Creek trail along the westerly boundary of the site. Along with the existing trailhead parking lot. Other possible uses include a County off-leash dog park, a viewing gazebo at the top of Llama Hill, and community serving water facilities for the Pinery Water and Wastewater District.

park, a viewing gazebo at the top of Llama Hill, and community serving water facilities for the Pinery Water and Wastewater District.

The Design Guidelines for Pinery Village set forth planning and design direction for all new development in Pinery Village, including the Town Center District, the Business Park District, the Uplands Commercial District, the Residential District, and the Open Space District. Its purpose is to guide the physical development of the Pinery Village by:

- Establishing a Town Center identity as the focal point of the Village including an array of design elements;
- Implementing an overall coherent planning framework for all of Pinery Village, consistent and complementary to the Town Center vision;
- Establishing a Residential District community identity and array of design elements:
- Helping to obtain consistently high levels of design quality in the new buildings of the Town Center and the Village in its entirety;
- Establishing design guidelines in the Business Park District that encourages quality design within the functional requirements and economic constraints of these land uses, and;
- Assisting current and future developers in obtaining approvals by understanding the expectations of the approval process.

The primary purpose of the Design Guidelines is to set basic parameters, describe preferences and illustrate design intent. These guidelines serve as a framework within which creative design can and should occur over the life of the project based on specific user needs and evolving community preferences over time. These guidelines establish a framework through which a continuity of visual elements can be achieved within the project while accommodating varying tastes and building methods, which enrich the built environment. There is no one prescribed solution, but many options that can meet the basic requirements and intent of this document.

These Design Guidelines are one of several documents that provide development direction within Pinery Village. In addition to these Design Guidelines, these include, but are not limited to:

- · The Pinery PD Development Guide, as Amended
- Douglas County Zoning Resolution
- Douglas County Subdivision Resolution
- Douglas County Site Improvement Plan Package
- CC&R's and restrictions contained in the Purchase and Sale agreements, deed and easements.

The above referenced documents govern design direction not included in these Design Guidelines.

PINERY VILLAGE VISION

The vision of the Pinery Village is as follows:

"Create an environment designed around the Town Center, which will serve as the heart and cultural center for the residents in the South Parker Road Community Corridor. Create the framework for architecture and pedestrian oriented streetscapes unique to the entire community, and promote uses that will encourage gathering and socializing. Ensure that design elements, site features and overall design style are consistent between the Town Center and the remainder of the site. Develop a plan, which is economically feasible and market driven, to ensure the overall success of the project."

All figures and exhibits in these Design Guidelines are conceptual and are meant to provide a general description of potential character only. Specific designs for all spaces, elements, buildings and improvements shall be completed per County standards.

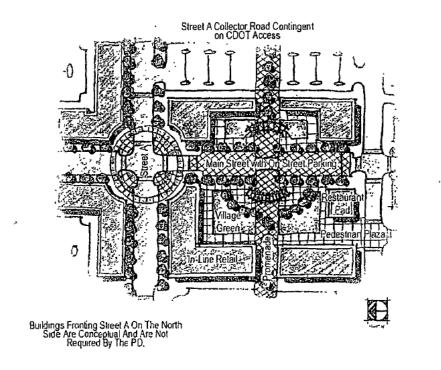


Figure 1: Pinery Village Town Center Concept

PINERY VILLAGE TOWN CENTER CONCEPT

Pinery Village Town Center is intended to be the distinctive, identifiable focal and gathering point of the Community Corridor. The Town Center will include community serving professional office, retail, civic and recreational uses. It provides an opportunity for people to live, work, shop and play in a vital town setting. The Town Center will

provide a sense of place for the overall Pinery Village and the Community Corridor, as a gathering place, which gives the residents of the surrounding communities an opportunity to participate in community civic and social activities.

CIRCULATION

The pedestrian and vehicular circulation system is designed to make it easy to walk and bike from place to place in the Pinery Village and from other adjoining neighborhoods throughout the project and to the Cherry Creek open space. The pedestrian system is focused on linking the Pinery Village Districts with one another to provide an alternative to using the automobile. Pedestrian ways that reinforce this concept link all key features such as the Town Square, the Residential District, the Uplands Commercial District, the RTD park-n-ride lot, the existing Cherry Creek open space trailhead parking lot and the Town Center. Pedestrian ways are emphasized with design treatments that enhance the walking experience. The pedestrian ways are in turn connected to the highly regarded Cherry Creek trail system linking the project to the Cherry Creek open space, Pinery Country Club and the Pinery community beyond. Collector Road A, Collector Road B south of A, and North Pinery Parkway shall all feature detached sidewalks and tree plantings. Pad sites shall be linked to the Town Center and other use areas via pedestrian sidewalks and trails which are given a high priority in individual site layout.

SHAPING SPACE

The integrated pedestrian and vehicular framework provides the ideal method for shaping public and private spaces. This shaping of spaces leads to the creation of "outdoor pockets" where the civic and social elements of the Community Corridor can find a home and flourish. The clustering of buildings around the Town Center establishes the desired outdoor civic spaces that animate the public realm. Such areas can be programmed with civic activities and adjacent land uses to bring the community together in this gathering place to foster a sense of community and civic involvement and pride. The Cherry Creek trailhead with the extensive pedestrian trail network will serve as the recreational hub for the area residents.

MONUMENTATION

Many opportunities for signage and landmarks help people find their way and enjoy the visual experience. Monumentation includes gateways and landmarks that create identity and visual orientation. Monumentation will consist of primary and secondary monuments. Monuments should be of similar character to those shown below.

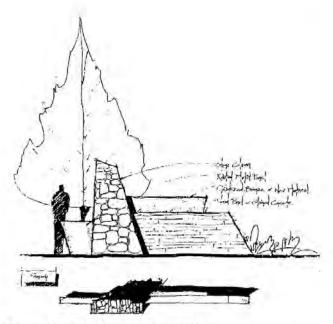


Figure 2: Primary Monument Character

 Primary – these monuments provide a sense of arrival at Pinery Village and provide the traveler with the sense that they are entering a special place.

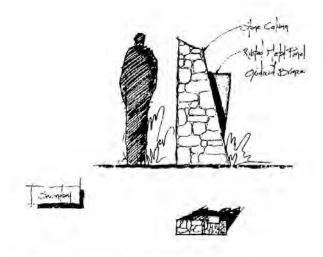


Figure 3: Secondary Monument Character

 Secondary – these monuments provide a sense of visual identity to Pinery Village while orienting the traveler as they make their way through the community. Secondary monuments identify and call out districts and subdistricts throughout the Village, and create a sense of continuity throughout the Village.

STREETSCAPE

The framework and the streetscape provides the design enhancements that help to reinforce the pedestrian and vehicular circulation network that is so vital to integrating the land uses within the Village. These Design Guidelines encourage the use of a hierarchy of streetscape treatments that together help to create a unifying character yet distinguish special places within the Village. Streetscape elements include street trees, benches, planters, fencing, light fixtures, signage, waste receptacles and paving accents to help establish the project's unique identity.

Benches and Waste Receptacles

Benches and waste receptacles shall be consistent with the prairie modern theme emulated throughout the community. Benches and trash receptacles shall be well designed and stylized similar to those shown below, and shall be consistent throughout the community and complementary to each other. Metal, or a combination of wood and metal are the preferred materials for these ground-level amenities.

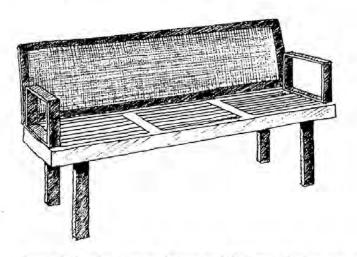


Figure 4: Bench with wood slut seat and black metal back, arms and legs




Figure 5: Black mesh-metal waste receptacle

Paving Materials

The accent patterns and accent materials of sidewalks and other publicly accessible walkways will help to establish the character of the Town Center. Since the developer, its successors and assigns will be responsible for installing the paving materials in and adjacent to each development, it is important that the design objectives be understood and implemented in the Town Center. Patterned and/or colored concrete accents should be used as appropriate on the streets within the "Town Center District". Examples of possible patterns include, but are not limited to Roman Brick and Stone Setts patterns. Pavers shall be used as an accent material at key nodes within pedestrian elements. The following sketches depict the intended character of accent patterns within the Pinery Village.

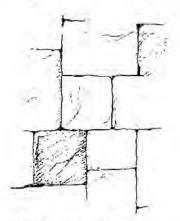


Figure 6: Stone Setts Pattern

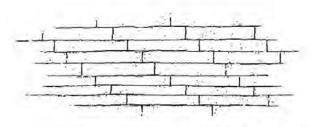


Figure 7: Roman Brick Pattern

TOWN CENTER DESIGN GUIDELINES

Architectural Design Guidelines

Overview

High-quality architecture is an essential component in fulfilling the objectives of the Town Center. The architectural theme for the Town Center shall be predominantly "Colorado Craftsman." This shall not preclude the integration of other architectural styles. Such considerations shall be made on a case-by-case basis by the Architectural Review Committee during preliminary review and the County at the time of Site Improvement Plan. The architectural design for the Town Center shall encourage the use of local indigenous materials, colors and design forms to evoke a timeless identity for the Town Center. The goal is to create new expressions of timeless traditions that respond both to the design influence and design elements of mountain living. Architectural design within the Town Center District shall be a diverse mix of style and form to add a unique character to this area. The architectural design should provide a consistent quality, measured, to a great degree, by the pedestrian experience of the streets, sidewalks and by an architectural expression that provides character without being obtrusive or artificial. See Exhibit 4.

Guideline Recommendations

Of all the layers that combine to form the Town Center District, architecture will certainly be the most prominent component. Both visually and physically, architecture will play a major role in defining the overall design character and mix of uses. The design and location of the buildings should attempt to follow these architectural guidelines with specific emphasis on the following:

- Promote an animated street presence with a mix of street-level uses, interesting building facades, doors, windows on the street where appropriate, careful design of lighting, awnings, signage and other elements that animate the pedestrian experience.
- Promote variety in building design, character and expression by ensuring a thoughtful integration of many design solutions.

- Promote a variety of building types, including a range of heights, scale and proportion that supports an integrated shopping destinations, food venues, service businesses and other mixed uses.
- Building location is as important as building style. Special architectural elements, character, transparency and a higher level of materials and detailing should be encouraged to highlight corridors, focal points and crossroads throughout the Town Center District.

Architectural Screening

- Minimize the impact of all roof-mounted mechanical equipment. All mechanical equipment, including but not limited to air-conditioning units (generally "roof-top units, or "RTUs") located on a roof shall be screened from view from State Highway 83 to the maximum extent possible. The preferred methods for screening are identified in order, as follows:
 - Screening shall be accomplished by the use of a raised parapet or other sloped roof structures (together, "screening elements"), designed as an integral component of building elevations and form, in conjunction with the locating and clustering of RTU's in proximity to the screening elements.
 - o In the event that rooftop elements cannot be located to utilize screening elements, due to excessive height, screening elements may be utilized within interior portions of the rooftop. Such screening element design shall provide for cohesive continuation of, and physical connection to, the screening element form and materials as established on the principle elevations and roofline of the structure, and shall relate appropriately to established building massing, form and architectural detail. Screening of interior portions of the roof area shall also provide for locating and clustering RTU's so as to minimize the necessity for use of screening elements.
 - o It is the intent of these screening techniques to avoid "floating" or "detached" RTU's and to provide for coordinated siting and location of necessary RTUs through the consideration of their location as part of the architectural design of the interior spaces and uses within the buildings. Further, smaller roof penetrations, such as plumbing vents may be located outside of such screening areas but must be clustered and organized and shall not be located in an unorganized fashion across any roof surface. Such features shall be painted to match the roof surface.
 - If, due to topography, the roof membrane is visible, the roof membrane shall be one consistent or complementary color throughout the Town Center District.
 - Equipment used for mechanical, processing, trash collection or equipment used for suppressing noise, odors or the like that

protrudes from the side of a building or is located on the ground adjacent to a building shall be screened from public view as much as practical with materials that are consistent with, and/or complementary to, the primary architectural materials used on the principle structure. Where miscellaneous exterior equipment cannot be fully screened with matching building materials, landscaping may be used as additional screening.

Building Articulation

Building facades and entries should employ a variety of articulations on the facades including but not limited to:

- Wall offsets
- Architectural detailing
 - o Pilasters
 - o Coping
 - o Comices
- Recessed building openings
- Grouping of windows
- Sufficient architectural detailing and design for all visually prominent building facades
- Awnings
- Four-sided architecture

Building Materials

The use of high-quality materials shall be encouraged, suggesting a preference toward native materials, with respect for local building techniques.

Workmanship and materials on all construction, assemblies, finishes and other architectural elements shall be of high quality. Materials shall be durable and have a record of low maintenance and replacement cost. Material of roofs and walls shall be non-reflective.

A variety of materials shall be utilized on the facades, which could include stone, scamed metals (nonreflective), wood or cemetitious siding, stucco, brick and other similar materials. At least two building materials, as approved by the review committee, shall be utilized for each facade.

Materials such as seamed architectural metals (nonreflective), concrete, clay and/or slate tiles should be used on all pitched roof surfaces. Internal roof drains are recommended.

Colors

The palette of building colors shall be generally warm and rich in tone, in the range of natural colors and earth tones, however, primary colors are allowed within the Town Center.

- Accent colors may be used to highlight entries, bases or special areas in a very limited application. Accent colors may also be used on building details such as mullions, awning, cornice, column capitals and selected trim.
- Finished colors should be natural in tone, with the natural material exposed, stained or sealed.
- The use of corporate colors, if different in nature than described herein, shall be reviewed initially by the Architectural Review Committee, and then by the County during Site Improvement Plan.

Grading and Slope Transitions

Grading

Grade slopes for landscape areas shall not exceed 3:1. Retaining walls shall be encouraged to not be taller than 4' without stepping back in a series of walls. The setback areas of such walls shall be landscaped. Berms shall be smooth, rounded and continuous, with gently rounded contours, and blended from one property and development to another.

Acceptable methods for making slope transitions include:

- Place a building so that it is accessible from both high and low levels of the site it faces.
- Creating view overlooks, sitting areas, external stairs and ramps. Ramps may be no steeper than allowed by current A.D.A. and F.H.A. guidelines.

Landscaping

The purpose of this section is to provide continuous landscaped corridors, landscape features and highlights that will provide continuity and quality in Pinery Village. The landscape will promote compatibility between parcels, provide an overall pedestrian amenity, and minimize impact of the parking areas.

- Installation and maintenance
 - Landscape installation will comply with Douglas County standards.
- Coverage
 - c Landscape shall be installed on a minimum of 15% of the acreage of each lot or project. In these areas, landscape contribution shall consist of street trees and plantings associated with the building, such as window boxes, planters, pots, boxes and other planting in patio and courtyard setbacks.

- Materials
 - Landscape material in later phases of a development should be compatible with that of material planted in earlier phases.
- Landscape in Parking Areas at Streets
 - Landscape shall be installed along all property lines abutting streets and meet the appropriate requirements of the abutting street.
 - All landscaping in parking areas shall be separated from driving surfaces by curbs of at least 6 inches in height to protect the landscaping.
 - All parking shall be screened by landscaping buffers at parking lot edges. These buffers may be supplemented by a combination of the following elements.
 - o Earthen berms.
 - o View-obscuring fence with plant materials in front of the fence.
 - o Decorative masonry walls.
 - Parking areas should be designed for ease of maintenance including snow plowing and storage, cleaning and drainage and landscape maintenance and care.
 - Landscaped parking islands should be provided to break up large expanses of parking area.

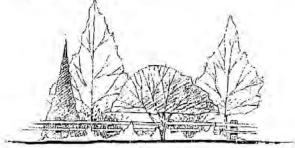


Figure 8: Landscape Screening Elevation Concept

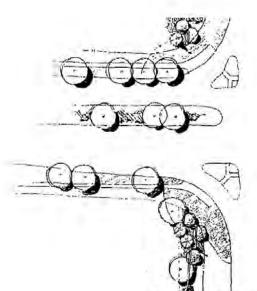


Figure: 9 Plan View Entry Lundscape Concept

Fencing

Community fencing at Pinery Village is designed to provide separation between public and private space while maintaining the prairie character and views of the Front Range. Fencing may consist of thematic fence, open rail fence, open-top fence and privacy fence in styles consistent with or similar to those shown below. Thematic fence should be used us accent fencing for entryways into and within Pinery Village. Its primary purpose is to enhance the landscape treatment and provide a sense of arrival. Open rail fence should be used as perimeter fencing around the residential development, as well as around the Uplands Commercial area and within the Business Park District. Thematic and open rail fence may also be used around parking areas and throughout the landscape as appropriate. Open-top fence should be used for fencing between individual residential lots, as well as for screening utilities, ground mechanicals and other similar uses throughout Pinery Village.




Figure 10: Thematic Fence for use at Entryways and along Common Areas and Arterial Roadways




Figure 11: Open-Rail Fence for Use in Residential and Commercial Areas

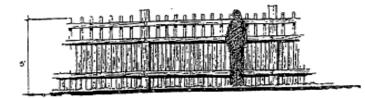


Figure 12: Open – Top Fence for Use in Residential and Commercial Areas for Screwning Purposes

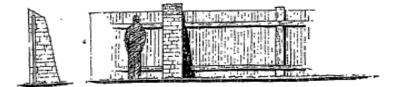
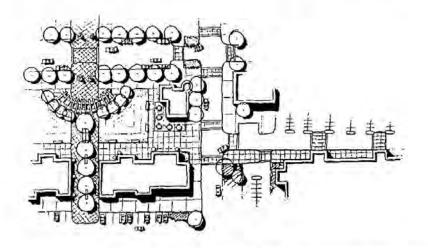


Figure 13: Privacy Fence for Use in Residential and Commercial Areas for Screening Purposes

Commercial Plaza or Gathering Space

A commercia plaza or gathering space of at least 15,000 square feet or pedestrianized street design scheme shall be located within the Town Center area of the development. This plaza or gathering space or pedestrianized street design scheme may utilize both hardscape and landscape elements. It will include a minimum, an opportunity for passive or active entertainment/recreation, a seating element and either landscape or public art element. This space shall be publicly accessible to visitors or Town Center, and shall be designed in a style consistent with the overall architectural theme of the Center. A concept site plan depicting the commercial plaza is shown below. It incorporates hardscape and landscape elements, seating areas for restaurants, planter beds, vertical elements such as pergolas and/or gazebos, and opportunity for active and passive recreation. Materials shall include stone, stone inset, patterned and colored



concrete, brick pavers and similar hardscape materials. The concept as shown is subject to change and is intended only for the purposes of expressing intended character.

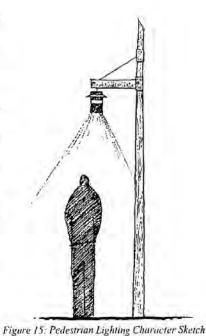
Figure 14: Town Center Commercial Plaza Character

Site and Building Lighting

Provide safe and adequate lighting for nighttime safety and convenience for drivers and pedestrians, coupled with a dynamic and attractive evening environment within in the Town Center District.

- Lamp and Fixture Selection
 - The site lighting shall be a white light metal halide specification to create consistency throughout the Town Center District. The fixture shall be a total cut-off type luminaire with vertical reflector and flat lens.
 - o All lighting shall be full cut-off.
- Minimum Lighting Levels
 - Light originating on the site shall not extend beyond the Town Center District property line (Zero (0) foot candles at the property edges.)
- Specialty Streetscape lighting is encouraged similar to that depicted in these Design Guidelines.
 - Exterior Building Lighting
 - 5 General building lighting or other building lighting is permitted only by approval of the Architectural Review Committee and the County, Where building exteriors are lighted, the lighting shall articulate the particular building design as well as provide for safety and case of pedestrian movement.

- Accent lighting of building features and entries is encouraged.
- Parking Lot Lighting
 - Maximum fixture height for pole mounted parking lot lighting shall be thirty (30) feet.
 - Fixtures, light color, and levels of illumination shall be consistent within each area of the Town Center District. Onsite lighting shall complement and reinforce the architecture and site design of each project and maintain design continuity from parcel to parcel.
- Service Area Lighting
 - Service area lighting shall be confined to the service area.
 - The use of floodlights is prohibited.



- Neon Lighting
 - Neon lighting or neon accent lighting is not permitted in Pinery Village.

itted in

 Exterior lighting exclusive of the pedestrian light fixtures shall be designed and located to confine direct light rays to the premises and be compatible with lighting on adjacent parcels and streets.

Town Center Storefronts

The goal of the Town Center area is to create a critical mass of retailers within a pedestrian scale retail district. Storefronts shall be continuous and closely spaced to encourage shopper and pedestrian movement.

- Storefront design shall achieve an intimate scale, by breaking up the storefront into small units, related to pedestrian scale. Surfaces shall be divided by mullions, awnings, signage, decorative elements, and other devices.
- Awnings shall be mounted at least 8' above the sidewalk, and shall project not more than 4' from the face of the building. Awnings may have a single color, or a variety of colors with contrasting lettering or symbols all subject to review and approval by the Review Committee and the County.

Parking

Balancing the realities of car-related necessities (streets, parking, etc.) with the desired character of the project is a significant challenge. The goal is to provide adequate parking, both quantity and location, while promoting creative strategies that support the overall needs of the Town Center District and the entire Pinery Village Parking will be provided through a combination of on-street and off-street surface lots.

Parking guidelines include the following:

- Parking for a particular store or building need not be located on the same lot, provided that the total parking requirement for each use is satisfied.
- A combination of landscaping and landforms will be utilized to soften the views of the parking areas from major streets and vistas including views from the Pinery and State Highway 83.
- Create strategies for shared parking between adjacent uses and / or parcels, taking advantage of peak and off-peak cycles, business hours, nighttime activities, special events and other needs
- Provide location for bicycle storage and racks throughout the Town Center District at major nodes.
- Utilize landscape treatment strategies to soften parking area edges, provide shade, integrate native plantings, offset islands and other ideas to reduce the visual impact of parking areas.
- Common, shared or joint use parking shall be permitted, provided that it is demonstrated that total overall parking supply or accessibility is not compromised for the programmed uses. Required parking spaces may be reduced by up to 25% upon approval of a Transportation Management Plan by the Douglas County Planning Department.
- The primary objective is to provide a balance of surface lots and on-street parking with ample quantities that serve the mix of uses. In addition to providing adequate space, excellent design is a major factor as well.

Circulation

- Common and individual access drives should be shared between uses to the greatest extent possible. Access drives should be combined to provide a full intersection at the street. Individual access points along internal drives should be shared when possible.
- Access drives shall be aligned across local streets to facilitate traffic flows and organization of landscaping.
- Access drives and parking areas shall be designed to incorporate efficient vehicle stacking within the parcel during peak periods.
- Except for shared driveways and cross access, all vehicular circulation shall be internal to the site.

- Vehicular connections shall be provided between lots to enable parking lots to be combined with lots of adjacent parcels.
- The design of off-street parking shall not allow or encourage drivers to back vehicles onto the public right-of-way from these parking areas.

Screening

The objective of this section is to ensure that building equipment, stored materials, trash and other materials are stored safely and screened from public view.

- Exterior mechanical equipment and duct work and appurtenances, meters, electrical equipment, trash enclosures and other outside storage areas should be screened. Recommended screening measures may include the following:
 - Parapets and other architectural treatments for screening exterior mechanical equipment.
 - Walls consisting of concrete block, stone, brick, tile, wood, or other solid masonry material.
 - Lath or chain link fence only as permitted in the Pinery PD Development Guide Third Amendment for use in screening outside storage and other specified uses.
- Enclosure of uses
 - All permitted uses and their resulting products which are not required to be contained entirely within a fully enclosed structure should be screened from view from streets and neighboring properties.
- Off-street loading and service areas
 - All off-street loading and service areas and platforms shall be screened from view from adjacent streets and residential areas as described in this section, when possible.
 - These areas shall be screened using architectural materials compatible with the adjoining building or topography, and/or by landscaping.
 - Circulation and parking for service areas shall not disrupt the normal flow of on-street or off-site traffic. Off-street loading areas shall be designed to include adequate space for ingress, egress and maneuvering.
- Utilities
 - The location and placement of utility structures or devises shall be coordinated with public/private utility companies to maximize screening of such devices from public view. All utility distribution systems shall be underground. All utilities and services to building shall be screened.
- Walls
 - Walls between the landscape setback and building frontages shall not exceed a height of 3-feet, except for enclosures herein described.

 Walls shall be constructed with materials complementary to the style of adjacent buildings, except that no wood retaining walls will be permitted.

Site and Building Signage

Encourage the development of a quality signage and graphics program that presents a clear, hierarchy of information, direction and organization of the site and building signage within the Town Center District and which is compatible with the signage programs for the other districts. Sign standards shall be developed to create a pedestrian streetscape and to facilitate a vibrant shopping experience.

National retailers will be a key component to the success of the Town Center. Therefore, logo and branding signage shall be allowed, but incorporated into the design in a tasteful, blended manner.

This page intentionally left blank.

ţ

RESIDENTIAL DISTRICT DESIGN GUIDELINES

The proposed single-family detached residential units are intended to guide the creation of a residential community that provides a private home environment while at the same time encouraging pedestrian traffic and interaction of the residents within the development as a whole. Contiguous open space and a connective trail and sidewalk system will link all the lots with the Cherry Creek open space to the west, to the Pinery Country Club facilities to the east and to the Pinery Village Town Center to the north. The design intent is to develop low-maintenance "empty-nester" patio homes with main-floor master suites sited on homeowner associated maintained lots and common areas. While the target market will be for an active, mature clientele, the project will not be age restricted. A private gated entrance will serve the residential units and the internal roads will be private.

A variety of building elevations will be encouraged and each home shall have a two-car garage as a minimum. All residences shall have exterior elevations, roofs and details that shall be coordinated and consistent in their architectural treatment. Exterior elevations shall be designed to complement the natural and enhanced environments of Pinery Village.

Pedestrian access to the Cherry Creek trail system and the Pinery Country Club will be via the Foner Draw trail, located on the northern edge of the proposed residential development.

A 100' setback from the State Highway 83 (Parker Road) Right of Way to the residential lot lines shall provide a buffer from traffic. The buffer shall be landscaped as per a preliminary landscape plan to accompany the preliminary plan submittal for the residential development.

Residential standards

- Minimum floor area per unit 1,400 square feet
- Roof overhangs, architectural elements, and architectural features may project into the required setback no more than 18 inches.
- Roof materials all roof materials must be non-reflective and carry a minimum 25-year guarantee. Materials may consist of asphalt composite, clay, or concrete.

 Building materials – All exterior siding and finishes must be made of nonreflective materials. A minimum of two different materials are required for the façade of each home. Materials may include synthetic stucco, brick, thin set brick, stone, cementitious sideing, wood siding and any other material deemed to be of high quality and low maintenance by the master developer, its successors, and/or assigns.

BUSINESS PARK DISTRICT DESIGN GUIDELINES

The intent of the Business Park District is to allow for commercial, retail, office, light industrial, and outdoor storage uses within the Pinery Village. The Business Park sites are intended to function as a buffer and transitional land use from the existing industrial uses.

GUIDELINES APPLICABLE TO BUSINESS PARK DISTRICT DEVELOPMENTS

- Long, unarticulated facades shall be discouraged by employing any combination of the following to create visual interest and shadow lines: textured and/or patterned surfaces, projections of exterior building walls, recesses and reveals in exterior building walls, variations in color, window fenestration, roof overhangs, and/or changes in parapet height.
- Roofs are to be a prominent and complimentary element of a building's architecture. Buildings with flat roofs should be designed to create visual interest by using variations in parapet height. Pitched roofs can be integrated into a building's architecture and used to accent its facade by identifying entrances, providing pedestrian arcades, etc. Large monolithic expanses of pitched roofs should be discouraged. Materials such as seamed architectural metals, concrete, clay, and/or slate tiles should be used on all pitched roof surfaces. Internal roof drains are recommended.
- Position entries to buildings so they are easily identifiable from adjoining public right-of-way and primary access drives. The entrance to the building should be clearly defined.
- Loading docks and service drives/areas shall be combined between multiple sites, wherever possible.
- On-site loading docks and service areas should be oriented towards service roads. They should be located to minimize visibility from public streets or adjacent residential uses.
- Metal buildings are permitted, provided that architectural accents are utilized. Methods of architectural accents would be wainscoting, use of different colors and materials, placement of doors, window treatments, color bands, material changes, and an integral use of landscaping. Split face block for masonry aspects shall be encouraged when fronting public right of way.
- Trash enclosures shall be shielded from view by placement within buildings, or by enclosure within walls or fences a minimum of six (6) feet in height. Trash storage containers should not project above the screen wall or fence. Wall and fence materials

are encouraged to be identical to or compliment exterior building materials. Gates should be constructed of metal with screen material or cladding.

- Outdoor storage should be screened to the greatest extent possible. Storage materials should not be stacked or be visible above the enclosure, when viewed from the property line.
- Outside storage areas should be typically associated with the specific operation proposed for the building.
- Refuse areas and outside storage areas should not encroach into parking setbacks or landscape buffers.
- The location of exterior mechanical equipment associated with industrial processing or manufacturing operations should be such that it minimizes visual and auditory impacts to adjacent property and public streets, and should be mitigated with structural or appropriate landscape screening and buffering.
- · All lighting shall be full cutoff.

Architectural Screening

- Minimize the impact of all roof-mounted mechanical equipment. All mechanical equipment, including but not limited to air-conditioning units (generally "roof-top units, or "RTUs") located on a roof shall be screened from view from State Highway 83 to the maximum extent possible. The preferred methods for screening are identified in order, as follows:
 - Screening shall be accomplished by the use of a raised parapet or other sloped roof structures (together, "screening elements"), designed as an integral component of building elevations and form, in conjunction with the locating and clustering of RTU's in proximity to the screening element.
 - In the event that rooftop elements cannot be located to utilize screening elements, due to excessive height, screening elements may be utilized within interior portions of the rooftop. Such screening element design shall provide for cohesive continuation of, and physical connection to, the screening element form and materials as established on the principle elevations and roofline of the structure, and shall relate appropriately to established building massing, form and architectural detail. Screening of interior portions of the roof area shall also provide for locating and clustering RTU's so as to minimize the necessity for use of screening elements.
 - It is the intent of these screening techniques to avoid "floating" or "detached" RTU's and to provide for coordinated siting and location of necessary RTUs through the consideration of their location as part of the architectural design of the interior spaces and uses within the buildings. Further, smaller roof penetrations, such as plumbing vents may be located outside of such screening areas but must be clustered and organized and shall not be located

in an unorganized fashion across any roof surface. Such features shall be painted to match the roof surface.

- If, due to topography, the roof membrane is visible, the roof membrane shall be one consistent or complementary color throughout the Business Park District.
- Equipment used for mechanical, processing, trash collection, or equipment used for suppressing noise, odors, or the like that protrudes from the side of a building or is located on the ground adjacent to a building shall be screened from public view as much as practical with materials that are consistent with, and/or complementary to, the primary architectural materials used on the principle structure. Where miscellaneous exterior equipment cannot be fully screened with matching building materials, landscaping may be used as additional screening.

OPEN SPACE DISTRICT GUIDELINES

The Open Space District is comprised of approximately 147 acres located generally on the western portion of the property, and along major drainages within the property. There is also significant open space tract located in the Northeast corner of the site which serves as a community separation buffer between the Town of Parker and Unincorporated Douglas County.

The Open Space District includes Cherry Creek, the Cherry Creek Trail, Fonder Draw, Llama Hill and the Douglas County established Riparian Conservation Zone. Pedestrian and bicycle paths shall lead from all other Pinery Village Districts to the Cherry Creek Trail.

Allowable uses within the Open Space District shall include active and passive recreation opportunities, a County maintained off-leash dog park, a tract for equestrian loading and unloading, and access to the Cherry Creek trail. Additional uses shall include community serving Pinery Water and Wastewater District water facilities, including a pond and a water treatment area, and reserved right of way for the North Pinery Parkway extension and crossing of Cherry Creek. Per the Pinery Development Guide Third Amendment, the developer, its successors and assigns shall be responsible for dedicating the right of way for future extension, but shall not be responsible for contributing to the cost of the roadway constructions, including the crossing for Cherry Creek. (See Pinery PD 3rd Amendment Mitigation Chapter, Item 15).

The Open Space District includes the Riparian Conservation Zone, which was established by Douglas County to preserve habitat and species specific to the Cherry Creek riparian area. Under no circumstances shall land disturbance occur within the RCZ without prior approval by Douglas County and US Fish and Wildlife Service.

Pedestrian and bicycle paths within the Open Space District shall be constructed of concrete or crusher fine materials with a minimum 8' cross section.

Construction of gazebos, picnic shelters, or other park facilities shall be the responsibility of the Pinery Commercial Metropolitan District 1 or 2, or the County as appropriate, and will be subject to review by the Architectural Review Committee and the County.

Water Storage Pond in Open Space

A water storage pond shall meet the following intent and design standards:

The water storage pond shall be a maximum size of four (4) acres and shall be enclosed by a security fence. Views to the pond and fence from the public trail system on Cherry Creek and Fonder Draw shall be substantially screened through a combination of berming and the use of native trees and shrubs, as determined through a site improvement plan, to the satisfaction of Douglas County. Berms shall be designed to undulate vertically and horizontally and shall provide for appropriate tapering from the undisturbed adjacent ground plane so as to maximize a natural appearance. Fencing material shall be of highquality. Limited, additional screening of existing wastewater treatment facilities from the Cherry Creek Trail view corridor shall also be provided.

-: 1] - - for

Figure 17: Water Storage Pond Elevation and Cross Section

Architectural/Materials Character Examples




Figure 18 A-D: Architectural Materials and Character Examples



Article VII: Ancillary Use Standards

A. Lighting

1. Except for outdoor recreation uses, all ground and building lighting shall produce no direct light rays or glare spillover, which extends beyond the boundaries of the property from which the light originates. The maximum permitted post height shall not exceed the following standards:

| Single Family Planning Area | 25 feet |
|---------------------------------------------------------|---------|
| Multi-Family Planning Area | 25 feet |
| Commercial and Convenience Commercial Planning Areas | 35 feet |
| Business Park Planning Area | 35 feet |
| Parks, Community Service & Other Planning Areas | 35 feet |

- 2. No flickering or flashing lights shall be permitted.
- 3. Light sources of luminaires shall not be located within landscape buffers, except on pedestrian walkways.
- 4. Because of their unique requirements for nighttime visibility and their limited hours of operation, ball diamonds, equestrian arenas, playing fields, tennis courts, handball and racquetball courts and other similar uses are exempted from the exterior lighting Height limitation given above. The outdoor recreational uses specified above shall not exceed maximum permitted post height of eighty (80) feet, provided that the luminaire is shielded to minimize light and glare spillover to adjacent residential property.

B. Signs

- <u>General.</u> All signs shall comply with the Douglas County Sign Regulations contained in the Douglas County Zoning Resolution (Part II, Section 19), as adopted on November 15, 1982, including amendments adopted on February 2, 1987. In addition to the provisions within the Douglas County Sign Regulations, the following signs shall <u>also</u> be allowed within the Planning Areas.
- 2. <u>Signs Not Subject to Permits</u> The following signs may be erected and maintained in all Planning Areas without a permit:
 - a. <u>Memorial Signs</u>. Memorial signs or tablets, names of buildings and date of erection when cut into any masonry surface or inlayed so as to be part of the building or when constructed of bronze or other incombustible material.
 - b. <u>Holiday Decorations</u>. Signs in the nature of decorations, clearly incidental and customary and commonly associated with any national, local or religious holiday; provided that such signs shall be displayed for a period of not more than sixty (60) days in any one(1) year, and may be of any type, number area, height, location, illumination or animation.

- c. <u>Bulletin or Activity Boards</u>. Bulletin Boards not over twenty (20) square feet in area for public, charitable or religious institutions where the same are located on the premises of said institutions.
- d. <u>Signs Within Buildings.</u> Any sign placed inside a building may be erected without a permit but subject to the safety regulations of the Uniform Building Code, provided that any sign permanently attached to the interior of the structure and visible from the exterior therefrom shall comply with the provisions of this section.
- e. <u>On-Site Information Signs</u>. Signs commonly associated with and limited to information and directions relating to the permitted use within the Planning Area, project(s), and/or lot on which the sign is located, provided that each such sign is limited to not more than six (6) square feet per sign in area, not more than eight (8) feet in height above grade; may be illuminated only from a concealed light source which does not flash, blink or fluctuate; and shall not be animated except that gauges and dials may be animated to the extent necessary to display correct measurement.
- f. Official Governmental Notices
- g. <u>Flag, Pennant or Insignia</u> of any nation, organization of nations, state, county, city, religious, civic or educational institution, except when such are used in connection with a commercial promotion or as an advertising device.
- h. <u>Temporary Or Permanent Signs Erected By Public Utility Companies</u> to warn of danger or hazardous conditions, including signs indicating the presence of underground cables, gas lines and similar devices.
- i. <u>Merchandise, Pictures, Models, Products or Services</u>, which are incorporated as an integral part of a window display.
- j. <u>Private Traffic Control Signs</u> which conform to the standards of the Colorado Manual of Uniform Traffic Control Devices.
- k. <u>Street Name Signs</u>. Street name signs, including the development or subdivision logo, in the color and design selected by Senior. However, street name signs which are not "standard" design shall be produced by Senior or the Homeowners Association.
- 3. Permitted Signs All Planning Areas
 - a. <u>General.</u> The following permanent and temporary signs function to identify major activities, uses and facilities and to direct persons to these activities, uses and facilities. These types of signs would include, but are not necessarily limited to: subdivision and major project entryway monuments and signs; identification signs for community facilities such as parks, churches, schools, golf courses, recreation facilities, community information and sales facilities; directional signs referring to community facilities; and subdivisions and projects within the PD Area.
 - b. <u>Permanent Entryway Signs</u>. Entryway signs or monuments shall be permitted to permanently identify each development area by the marketing name selected by Senior

including, but not limited to "The Pinery", "High Prairie Farms". These shall be called primary entryway signs. The entryway signs that may be placed at the south side of the south entrance (South Pinery Parkway) shall include wording referring to The Pinery. Individual subdivisions or projects within the PD Planning Areas may also have permanent entryway signs or monuments. These shall be called secondary entryway signs. A maximum of two (2) signs per entry shall be permitted. Primary entryway signs may be located at the intersection of arterial streets with State Highway 83, or where arterial streets or rural collector roadways exit or enter the perimeter boundary of the Planning Area. Primary entryway signs shall have a maximum sign area of one hundred twenty (120) square feet and a maximum sign height of eight (8) feet. Primary entryway signs shall have a minimum setback from public street rights-of-way of twenty (20) feet and a maximum monument height of eight (8) feet. Existing sign monuments, which do not comply with the criteria, shall be permitted to change the sign content and shall not be required to comply to these criteria. Secondary entryway signs shall be limited to thirty-five (35) square feet. Secondary entryway signs shall have a maximum sign height of six (6) feet.

c. <u>Permanent Directional Signs</u>. Directional signs shall be permitted as necessary to provide adequate direction to a particular project, subdivision or use. In no case shall the number of signs exceed three (3) per project, subdivision or use. Individual signs shall not exceed fifteen (15) square feet total face area. Signs which indicate the location of a number of project(s), subdivisions or uses shall also be permitted, in which case the face area of each panel of such a consolidated sign shall not exceed ten (10) square feet and an aggregate size of thirty-five (35) square feet and must be of uniform design and size. The maximum height for these signs shall be eight (8) feet.

4. <u>Permitted Signs- Residential Planning Areas</u>

- a. All signs permitted in the Douglas County Sign Regulations, Section 19,C(1) "On Site Signs".
- b. <u>Development Signs</u>. Development signs used by an owner, builder or developer to announce or advertise property for sale, rent or lease during the construction, sale, lease or rental period shall be permitted. A maximum of two (2) development signs per project shall be permitted. Each sign shall not exceed one-hundred (100) square foot face area and the total face area shall not exceed ninety-six (96) square feet.

The maximum height for each development sign shall be eight (8) feet. No temporary development sign shall remain beyond the completion of the construction, leasing and sale period, whichever comes first, but in no case shall remain longer than two (2) years.

c. <u>Directional Signs</u>. Directional signs shall be permitted as necessary to provide adequate direction to a particular project undergoing active construction, sale, leasing, or renting, activity. In no case shall the number of signs exceed three (3) per use or project under construction or property being offered for sale, lease, or rent. Individual project signs shall not exceed fifteen (15) square feet in face area. Signs which indicate the location of a number of uses or projects shall also be permitted, in which case the face area of each panel of such a consolidated sign shall not exceed ten (10) square feet and an

aggregate size of thirty-five (35) square feet and must be of uniform design and size. The maximum height for these signs shall be eight (8) feet. In no case shall any of these signs impair traffic movement or visibility.

- 5. Permitted Signs Convenience Commercial and Commercial Planning Areas.
 - a. All signs permitted in the Douglas County Sign Regulations, Section 19,C(2) "On Site Signs".
 - b. <u>Development Signs</u>. Temporary development signs used by an owner, builder or developer to advertise property for sale, rent or lease during the construction or sales period shall be located on-site within the Convenience Commercial, Commercial or Business Park Area under construction or offered for sale, lease or rent. A maximum of two (2) development signs shall be permitted per project. The total sign area of all development signs per project shall not exceed two hundred (200) square feet. Each development sign shall be setback a minimum of fifteen (15) feet from all property lines and shall not exceed fifteen (15) feet in height. No temporary development signs shall remain beyond the completion of the construction, leasing or sales period whichever comes first.
 - c. <u>Projecting Signs</u>. One (1) projecting wall sign is permitted per use in Convenience Commercial, Commercial or Business Park Planning Areas for the purposes of advertising the business activity or wares. Such sign shall not exceed thirty (30) square feet in area and may advertise more than one (1) business. Projecting signs should be pinned away from the wall at least six (6) inches. Projecting signs should clear adjacent sidewalks by at least eight (8) feet. Angular projection signs shall be spaced no closer than fifty (50) feet apart. Projecting signs for each business or use shall be in lieu of any other allowable face or wall sign.

C. Fences and Retaining Walls

- <u>Fences</u>. The maximum fence height within all Planning Areas shall be eight (8) feet above finished grade, except within the Recreation Facilities Planning Areas; Parks and Open Space Planning Zones and Entryway Space Open Planning Zone where the maximum height shall be ten (10) feet. Public schools and public or private recreation facilities shall be exempt from these fence height standards.
- 2. <u>Materials.</u> Fences or walls shall be made of wood, brick, or stone, except that within Planning Area 38, fences or walls which screen outdoor storage from public areas or which abut residential planning areas or uses shall be of wood, brick, stone, or upon provision of adequate landscaping as determined by the Douglas County Planning Director, vinyl clad woven wire (chain link) with windscreen fabric may be used. Additionally within Planning Area 38, in outdoor storage areas that are not visible from public areas, or upon provision of adequate landscaping, as determined by the Douglas County Planning Director, the use of woven wire (chain link) fences is permitted. In all other planning areas, fences of woven wire (chain link) or unpainted concrete block shall not be allowed. Barbed wire fence may be allowed when located a minimum of 6'6" in height measured from the ground level outside of the fence, or for interim agricultural uses. Electric fence is not allowed except for interim agricultural uses.

- a. <u>Temporary Fences</u>. Temporary construction safety and security fences shall be permitted at construction sites. These fences may be chain link or wire mesh fences or any similar types of safety fence and shall be exempt from the maximum fence heights given above.
- b. <u>Location</u>. No fences shall be constructed within the Douglas County public right-of-way unless a variance is granted.

D. Screening

- 1. Truck loading, receiving, service or similar areas within Convenience Commercial, Commercial, and Business Park Planning Areas shall be properly screened by fencing, landscaping or other acceptable methods.
- 2. Trash containers shall be enclosed and screened to a height of six (6) feet.
- 3. Roof mounted equipment, ground level electrical boxes and mechanical equipment shall be placed or screened from public view. The screening shall be treated as an extension of the building's architecture and landscape architecture, materials and color.

E. Accessory or Primary Exterior Storage

Where accessory or primary exterior storage is permitted, outdoor material storage shall be enclosed and concealed by a solid fence (one completely preventing view) at least six (6) feet in height. Such fence shall be wood or masonry construction, except that within Planning Area 38, upon provision of adequate landscaping, as determined by the Douglas County Planning Director, vinyl clad woven wire (chain link) with windscreen fabric may be used to screen such area from public view. Additionally within Planning Area 38, in outdoor storage areas which are not visible from public areas, or upon provision of adequate landscaping, as determined by the Douglas County Planning Director, the use of woven wire (chain link) fences is permitted. Within all planning areas, where the screening fence coincides with any landscaping, the fence design shall be incorporated into and be integral with the design and construction of said landscaped area. Accessory outdoor storage shall not exceed the height of the fence, except for operable vehicles, trailers or other equipment designed to be towed or lifted as a single component, and shall not be visible from public areas or adjacent residential areas. No accessory outdoor storage shall be allowed within a required front setback or within any required landscaped area.

F. Common Open Space/Landscaping

(Property Owners Association Homeowners Association or Metropolitan District)

Open space may be provided within Planning Areas in the amount required within this Development Guide, excluding parking or areas covered by buildings. All private open space shall conform to the provisions contained herein.

- 1. Be intended for passive and/or active recreation uses.
- 2. Be left in its natural unaltered state, reestablished to its natural state, or landscaped and maintained, creating an environment appropriate for recreation.

- 3. Be accessible and usable to the residents when not inconsistent with public safety objectives.
- 4. Areas which qualify as open space include, but are not limited to:
 - a. Walkways, pedestrian paths, equestrian trails, bicycle paths, open plazas and malls, concourses, separate yards, terraces, natural drainage ways, open space buffers, playgrounds, improved rooftops and similar structures designed specifically for active and passive recreational use and which are not designated to be used by motor vehicles, except for emergency and service purposes.
 - b. Areas used for design purposes, such as planted or landscaped areas, flowerbeds and planters, including landscape areas within parking lots, and landscaped medians.
 - c. Aquatic areas, ponds and lakes.
 - d. Stormwater detention or retention areas.
 - e. Areas specifically designated as parks, tot-lots, or playgrounds.
- 5. Open space areas do not include:
 - a. Unused or left over portions of property which are specifically used for storage or outdoor areas which are developed for use as a storage area.
 - b. Motor vehicle uses such as parking lots, open-air showrooms, roads or service areas at, above or below ground level. However, landscaping over underground parking and landscaped areas within parking lots will be included.
- 6. <u>Title</u>

Title to common open space/landscaping area will be conveyed to the metropolitan district, homeowners association governing or serving homeowners within the subdivision.

Exhibit A

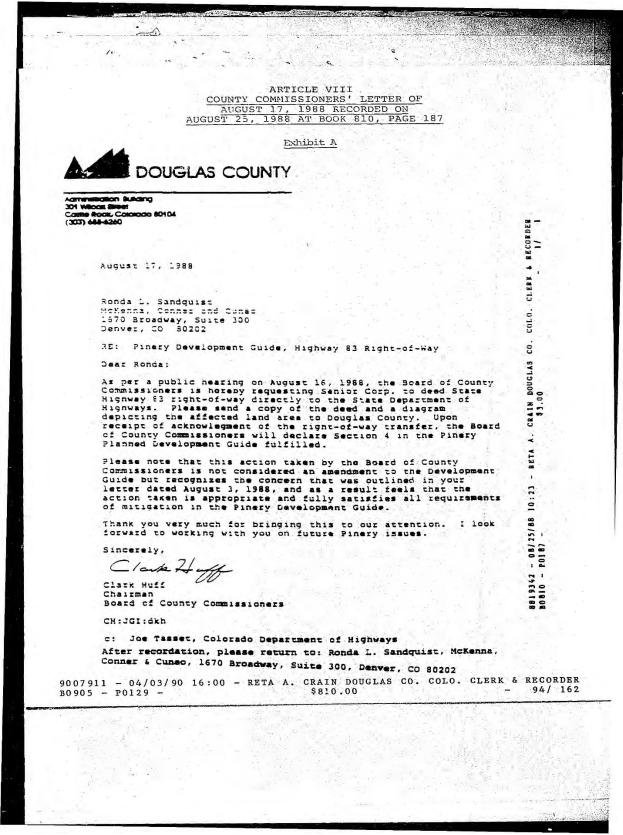
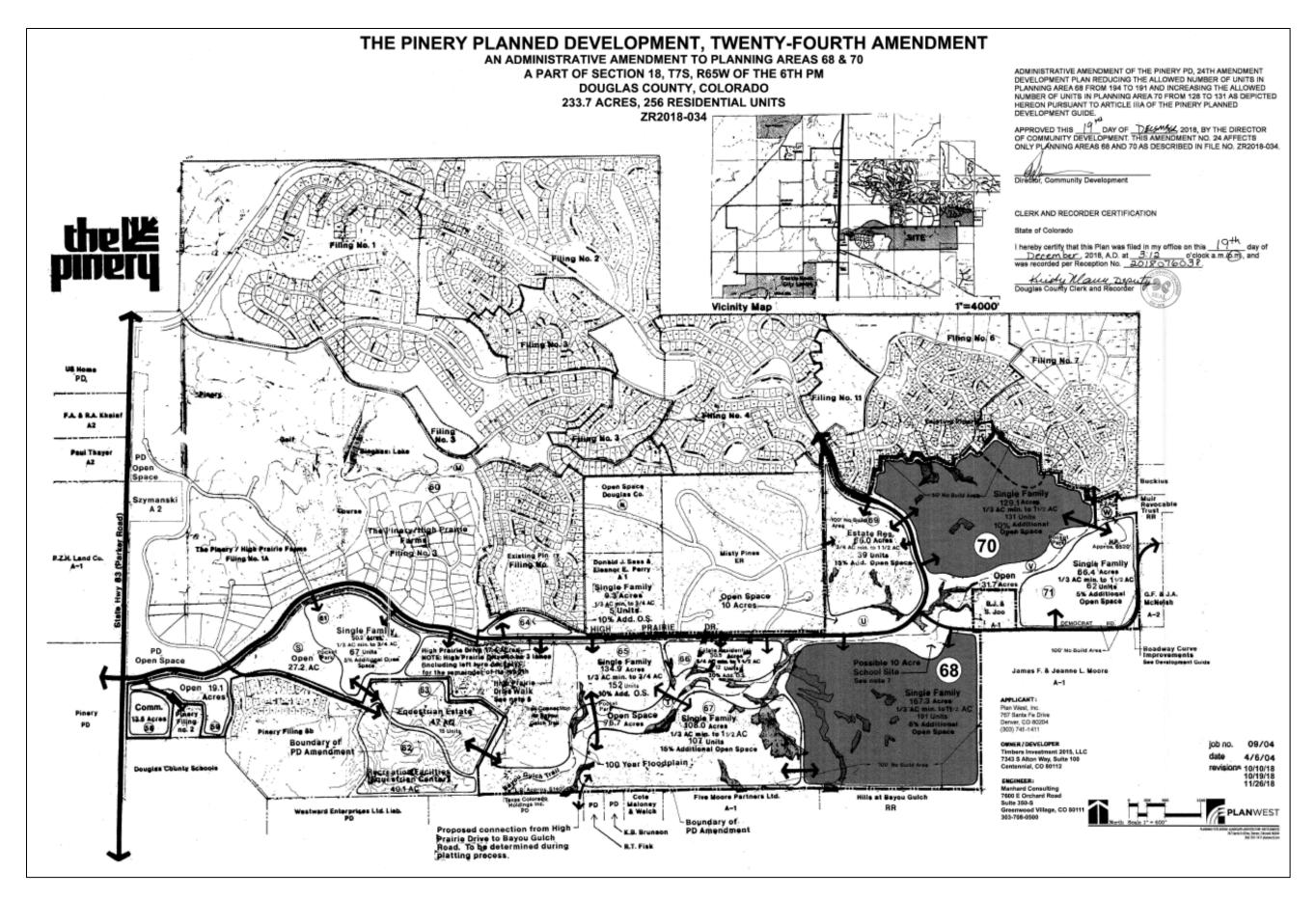
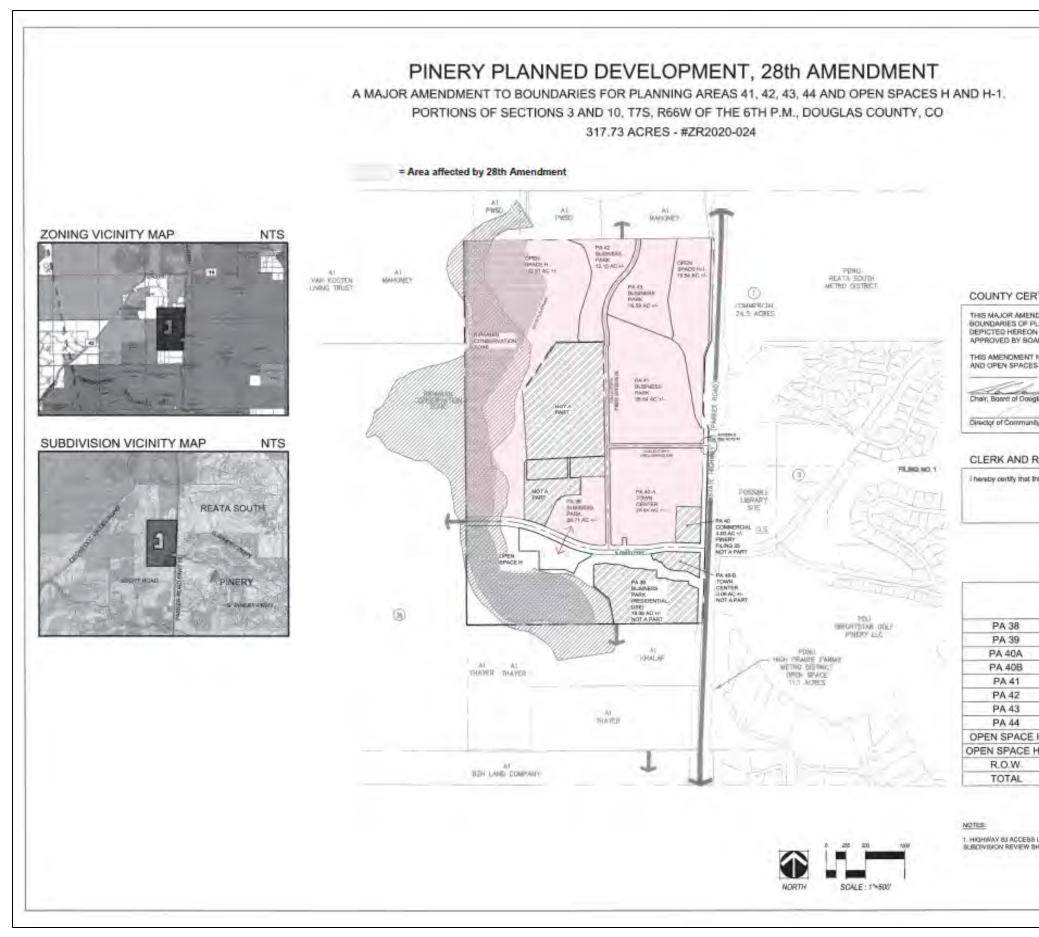


Exhibit B





| F | CATION | | | |
|------------|--------------------------------------------------------------------------------------------------------|--------------------------------------------------------------------|-------------------------------------------------------|------------------------------------------------------------------------------|
| NN | ING AREAS 41.4 | 2, 43, 44 AND OP | T PLAN AMENDIN EN SPACES H ANI DNS 3 AND 10 HAS | DH-1AS |
| DR | ESOLUTION NO | 021-090 ON | June 15, 202 | L |
| | 28 AFFE | | NING AREAS #1, # 0, ZR2020-024 | 2, 43, 44 |
| 6 | Yes . | 74 | de | |
| c | 10 C | | | |
| 2 | ounty Commission | ers Du | TE | |
| - | elopment | _ | NTE . | |
| Dev | | CTIFICATIO | ATE . | |
| Dev | elapment | RTIFICATIO | ATE . | |
| Dev | elopment ORDER CEI in was filed in my | D/ RTIFICATIO | ATE . | ABLE |
| Dev | elopment ORDER CEI in was filed in my | D/ RTIFICATIO | N | ABLE % AC |
| Dev | PLAN ACRES 29.71 | ETIFICATIO office on this Second this INING AREA UNITS | N LAND USE T | % AC 9.4 |
| Dev | PLAN ACRES 29.71 18.06 | CTIFICATIO | N N LAND USE T | % AC 9.4 5.7 |
| Dev | PLAN ACRES 29.71 18.06 29.64 | ETIFICATIO office on this Second this INING AREA UNITS | N LAND USE T | % AC 9.4 5.7 9.2 |
| Dev | PLAN ACRES 29.71 18.06 | ETIFICATIO office on this Second this INING AREA UNITS | N LAND USE T | % AC 9.4 5.7 |
| Dev | PLAN ACRES 29.71 18.06 29.64 3.09 | ETIFICATIO office on this Second this INING AREA UNITS | N LAND USE T | % AC 9.4 5.7 9.2 1.0 11.2 3.8 |
| Dev | PLAM ACRES 29.71 18.06 29.64 3.09 35.54 12.15 16.59 | ETIFICATIO office on this Second this INING AREA UNITS | N LAND USE T | % AC 9.4 5.7 9.2 1.0 11.2 3.8 5.2 |
| CO Piu | PLAN ACRES 29.71 18.06 29.64 3.09 35.54 12.15 16.59 0.00 | ETIFICATIO office on this Second this INING AREA UNITS | N LAND USE T | % AC 9.4 5.7 9.2 1.0 11.2 3.8 5.2 0.0 |
| Dev Pie | PLAN ACRES 29.71 18.06 29.64 3.09 35.54 12.15 16.59 0.00 132.81 | ETIFICATIO office on this Second this INING AREA UNITS | N LAND USE T | % AC 9.4 5.7 9.2 1.0 11.2 3.8 5.2 0.0 41.8 |
| Dev | PLAN ACRES 29.71 18.06 29.64 3.09 35.54 12.15 16.59 0.00 132.81 19.54 | ETIFICATIO office on this Second this INING AREA UNITS | N LAND USE T | % AC 9.4 5.7 9.2 1.0 11.2 3.8 5.2 0.0 41.8 6.2 |
| Dev Pie | PLAN ACRES 29.71 18.06 29.64 3.09 35.54 12.15 16.59 0.00 132.81 | ETIFICATIO office on this Second this INING AREA UNITS | N LAND USE T | % AC 9.4 5.7 9.2 1.0 11.2 3.8 5.2 0.0 41.8 |

Exhibit C

See PDF version of 3rd amendment for Exhibit C.